

## Mount Ainslie via West & East 132 Circuit





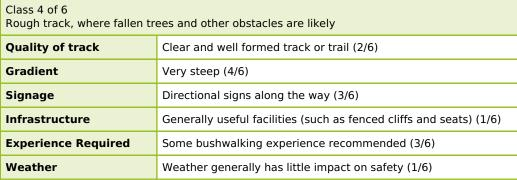


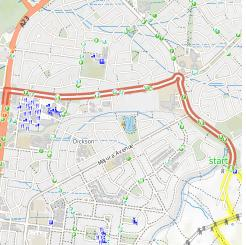


Starting from the intersection of Phillip Avenue and Kellaway Street, Hackett, this circuit walk explores Mount Ainslie Nature Reserve, leading via West & East 132 Tracks along with other tracks. Also visiting the summit of Mt. Ainslie with a side trip, the hike loops back to the start. Speaking of, with its iconic view of the Australian War Memorial and beyond, the lookout is a must-visit if you're a fan of the inauguration of the president in the USA. There is also a handy drinking fountain there to help cool you down as you enjoy the view. There are kangaroos and birdlife present, so hold on to your dog's leash just in case. Be mindful that there are unexploded ordnance on the eastern side of the Nature Reserve, so stay on track to be safe. Let us begin by acknowledging the Traditional Custodians of the land on which we travel today, and pay our respects to their Elders past and present.









Getting to the start: From Northbourne Avenue, A23

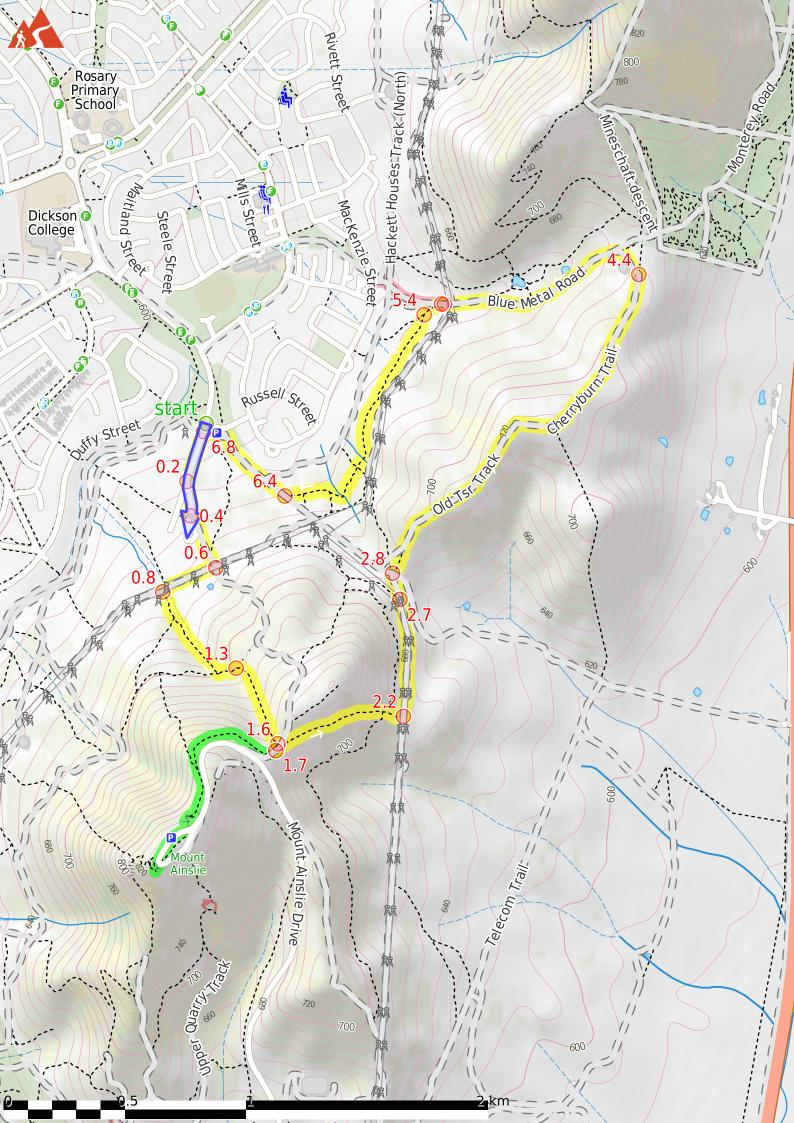
- Turn on to Mouat Street then drive for 30 m
- Continue onto Antill Street and drive for another 1.8 km
- At roundabout, take exit 3 onto Phillip Avenue and drive for another 1.3 km

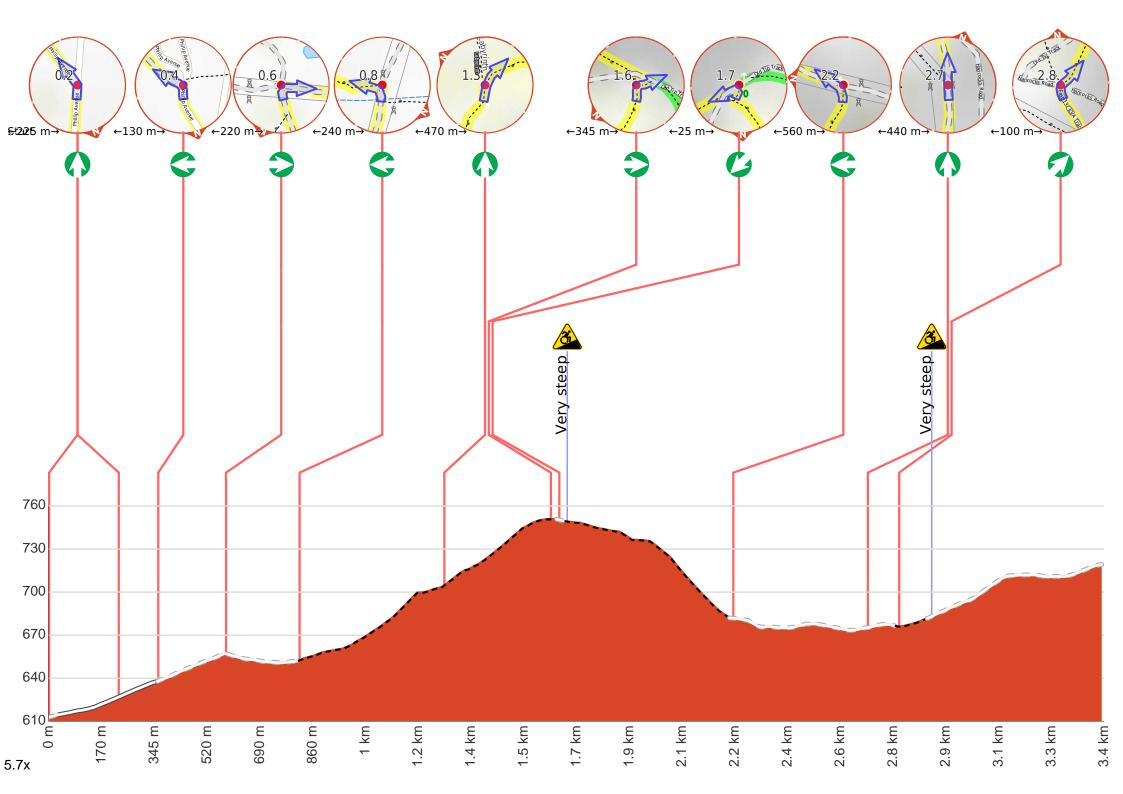
## Before you start any journey ensure you;

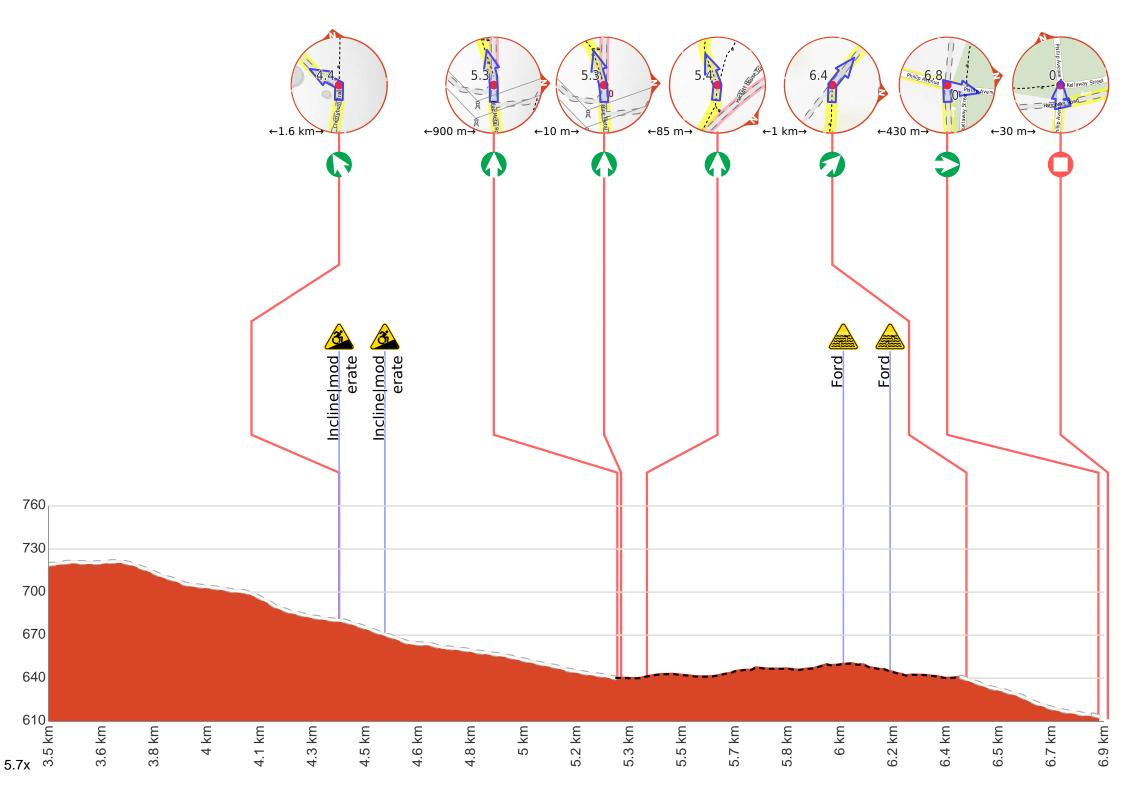
- Tell someone you trust where you are going and what to do if you are late returning
- · Have adequate equipment, supplies, skills & knowledge to undertake this journey safely
- Consider weather forecasts, park/track closures & fire dangers
- · Can respond to emergencies & call for help at any point
- Are healthy and fit enough for this journey

If not, change plans and stay safe. It is okay to delay and ask people for help.









**Getting started:** From the intersection of Phillip Avenue and Kellaway Street, head towards the green metal gate along the pavement. Head around the gate and continue straight along the concrete path(still Phillip Avenue), moving directly away from the gate. Veer left after about 200 metres as the road splits into two to continue along Mount Ainslie via West

At the intersection of Phillip Avenue & Kellaway Street **Start** heading along *Phillip Avenue* (a vehicle track).

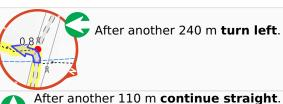
After another 30 m (at the intersection of Phillip Avenue & Hancocks Road) **continue straight**, to head along Phillip Avenue (a service road).

After another 195 m continue straight, to head along Phillip Avenue. Veer left.

After another 130 m (at the intersection of Phillip Avenue & Old Tip Track (Summit Access)) **turn left**, to head along Old Tip Track (Summit Access) (a vehicle track).

After another 175 m **continue straight**, to head along Old Tip Track (Summit Access).

After another 45 m (at the intersection of Old Tip Track (Summit Access) & West 132 KVA Track) **turn right**, to head along West 132 KVA Track.

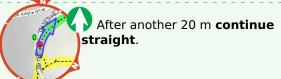


After another 360 m continue straight.



**Start of an optional side trip**: A highly recommended side trip to Mount Ainslie Lookout, providing you with a spectacular view over Canberra.

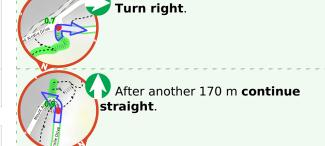
To start this optional side trip veer right here. **Start** heading along *Old Tip Track*.



Then head up the very steep (11% ~ 6.3°) earthen incline (about 630 m long)



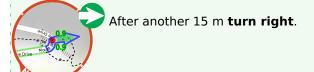
Then head up the steps (about 65 m long)



After another 50 m pass the "Mount Ainslie" (35 m on your left).

Then come to the "Marion Mahony Griffin Lookout" (on your right).

After another 7 m pass the water tap (20 m on your right).



Then head down the steps (about 30 m long)

After another 3 m come to the end.

Turn around and retrace your steps back the 950 m to the main route.

Back at the main route turn right and follow on from the 1.7 km waypoint.

After another 25 m **turn sharp left**, to head along Old Tip Track.

After another 25 m (at the intersection of Old Tip Track & Old Tip Track (Summit Access)) continue straight (a walking track).



Then head down the very steep (21%  $\sim$  11.9°) earthen incline (about 540 m long)



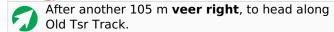
Continue straight.

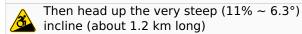


After another 90 m **turn left**, to head along East 132 KVA Track.

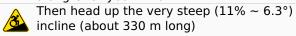


After another 100 m (at the intersection of Hancocks Road & East 132 KVA Track) **veer right** (a walking track).





At the intersection of Old Tsr Track & Cherryburn Trail **continue straight**, to head along Cherryburn Trail.



Then head down the very steep (15% ~ 8.5°) incline (about 345 m long)



Then head down the moderately steep (7% ~ 4°) earthen incline (about 880 m long)



**Continue straight**, to head along Blue Metal Road.



Then head down the moderately steep (7%  $\sim$  4°) surface|gravel incline (about 730 m long)



**Continue straight**, to head along Blue Metal Road.

After another 370 m continue straight, to head along Blue Metal Road.

**Start of an alternate access route**: An alternate access point from/to MacKenzie Street, Hackett.



**Start** heading along *Blue Metal Road*.

After another 70 m (at the intersection of Blue Metal Road & Hackett House Track) **continue straight**, to head along Blue Metal Road.

After another 205 m (at the intersection of Blue Metal Road & Hackett Houses Track (North)) continue straight, to head along Blue Metal Road (a service road).

After another 9 m head through the bicycle barrier.



After another 20 m come to the end.

A car park.







After another 640 m cross the ford.



After another 20 m continue straight.



After another 130 m cross the ford.



After another 55 m continue straight.



After another 190 m **veer right**, to head along Hancocks Road.



After another 100 m (at the intersection of Hancocks Road & Hackett Houses Track (South)) **continue straight**, to head along Hancocks Road.



After another 330 m (at the intersection of Hancocks Road & Phillip Avenue) **turn right**, to head along Phillip Avenue (a vehicle track).



After another 30 m come to the end.