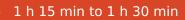


Ferndale Park Loop (Camaraigal Country)



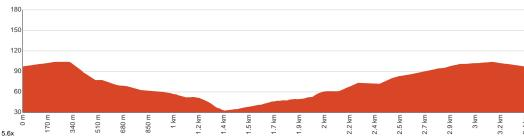


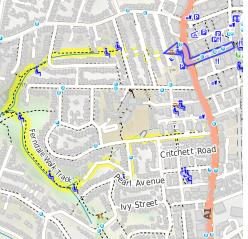






This is a short loop which escapes the city of Chatswood and drops down into the undeveloped valleys. The track is guiet and cool in the shade which the thick canopy provides. A great short walk or run during the lunch hour. Let us begin by acknowledging the Camaraigal people, Traditional Custodians of the land on which we travel today, and pay our respects to their Elders past and present.





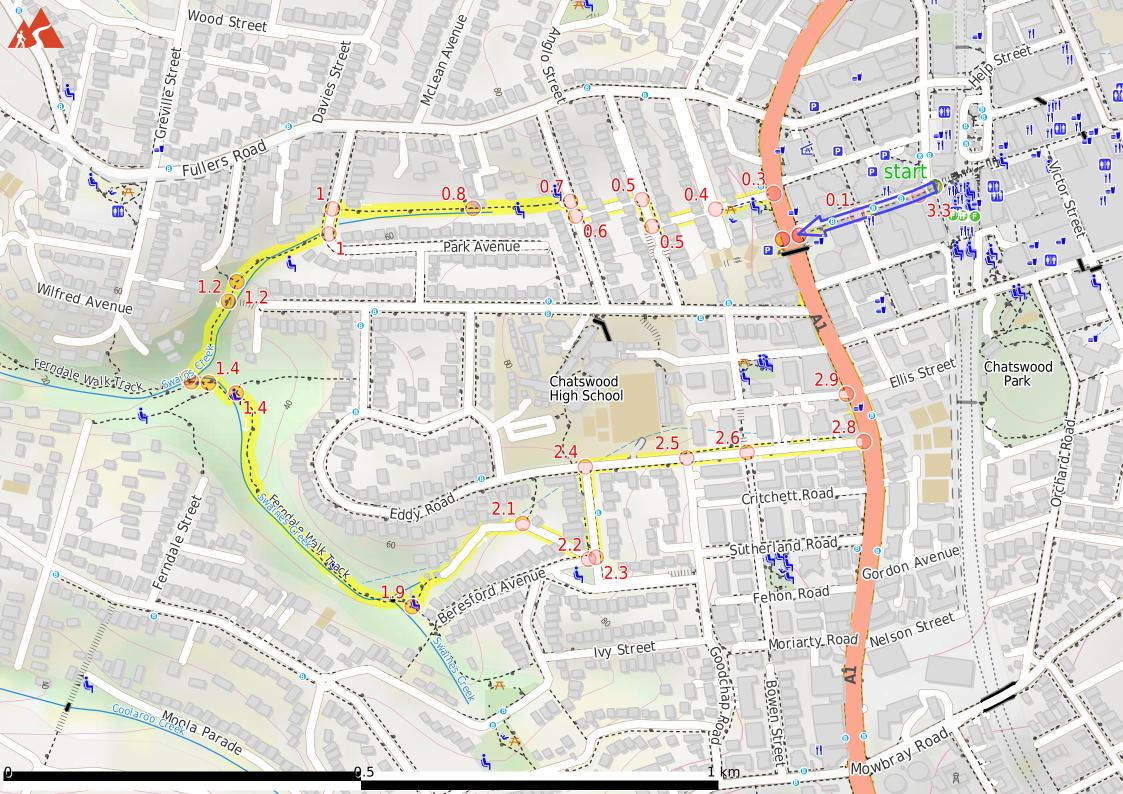
	Class 3 of 6 Formed track, with some branches and other obstacles	
	Quality of track	Formed track, with some branches and other obstacles (3/6)
	Gradient	Short steep hills (3/6)
	Signage	Directional signs along the way (3/6)
	Infrastructure	Limited facilities, not all cliffs are fenced (3/6)
	Experience Required	No experience required (1/6)
	Weather	Weather generally has little impact on safety (1/6)

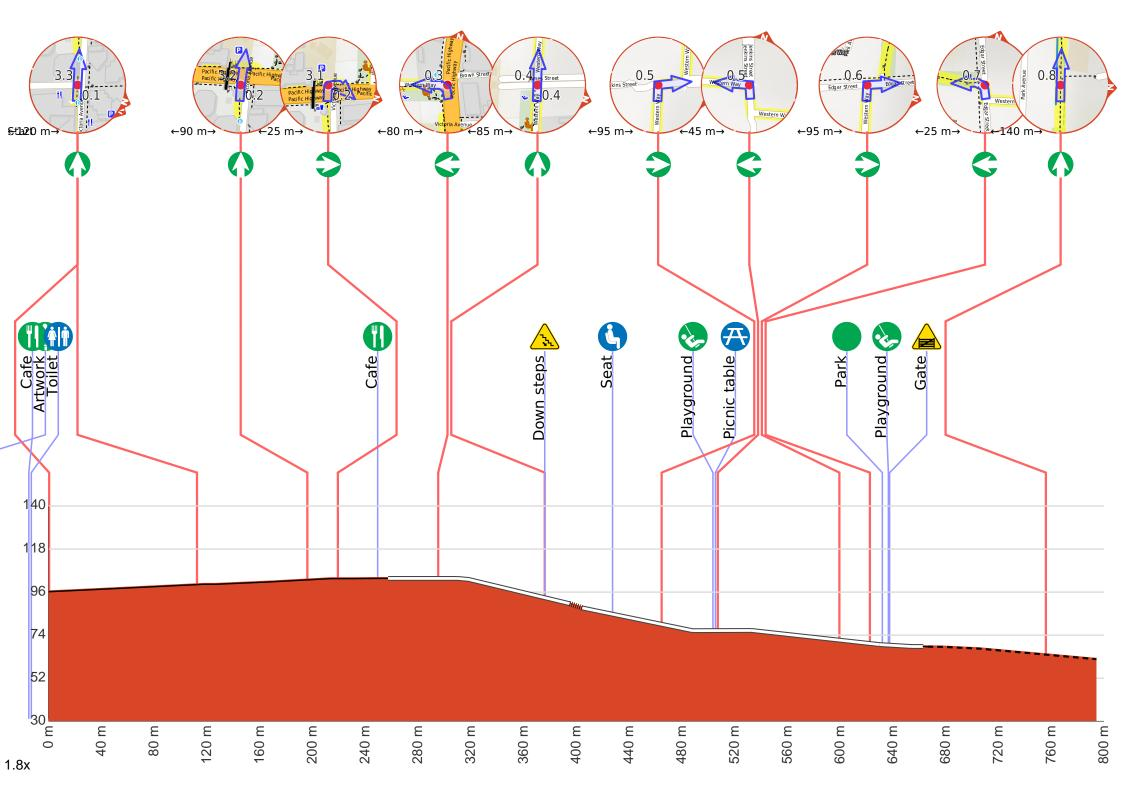
Before you start any journey ensure you;

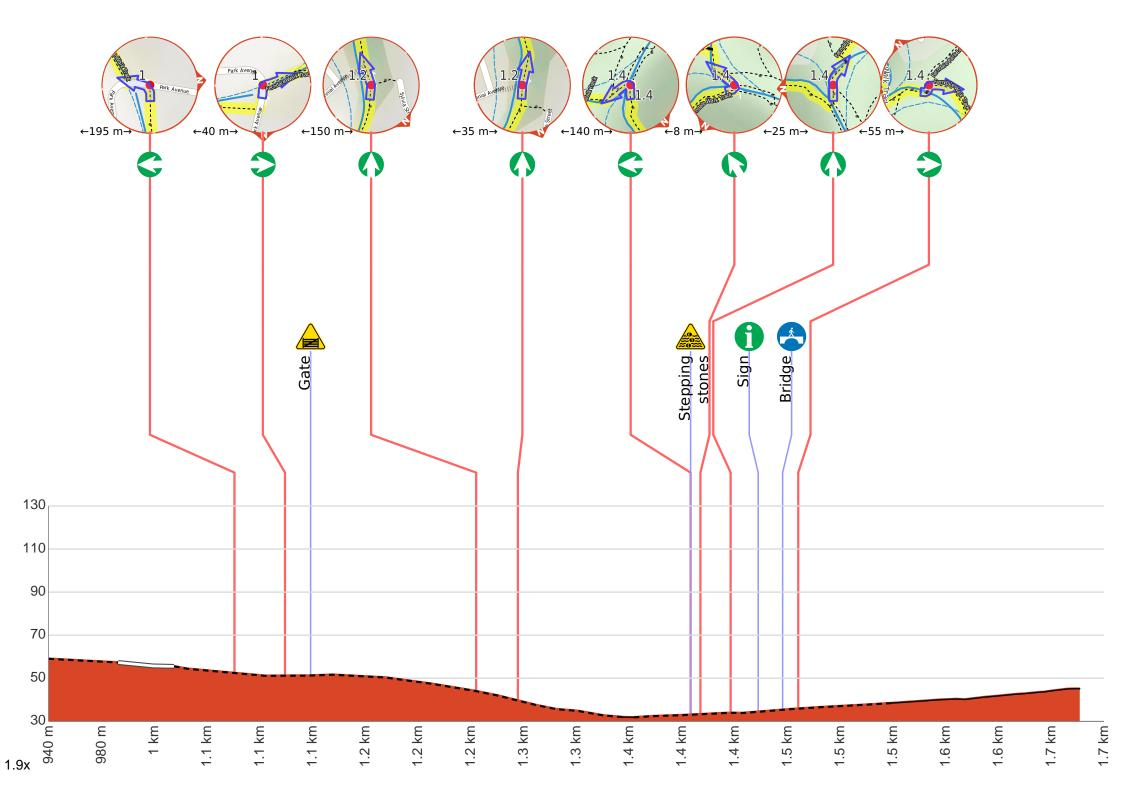
- Tell someone you trust where you are going and what to do if you are late returning
- · Have adequate equipment, supplies, skills & knowledge to undertake this journey safely
- Consider weather forecasts, park/track closures & fire dangers
- Can respond to emergencies & call for help at any point
- · Are healthy and fit enough for this journey

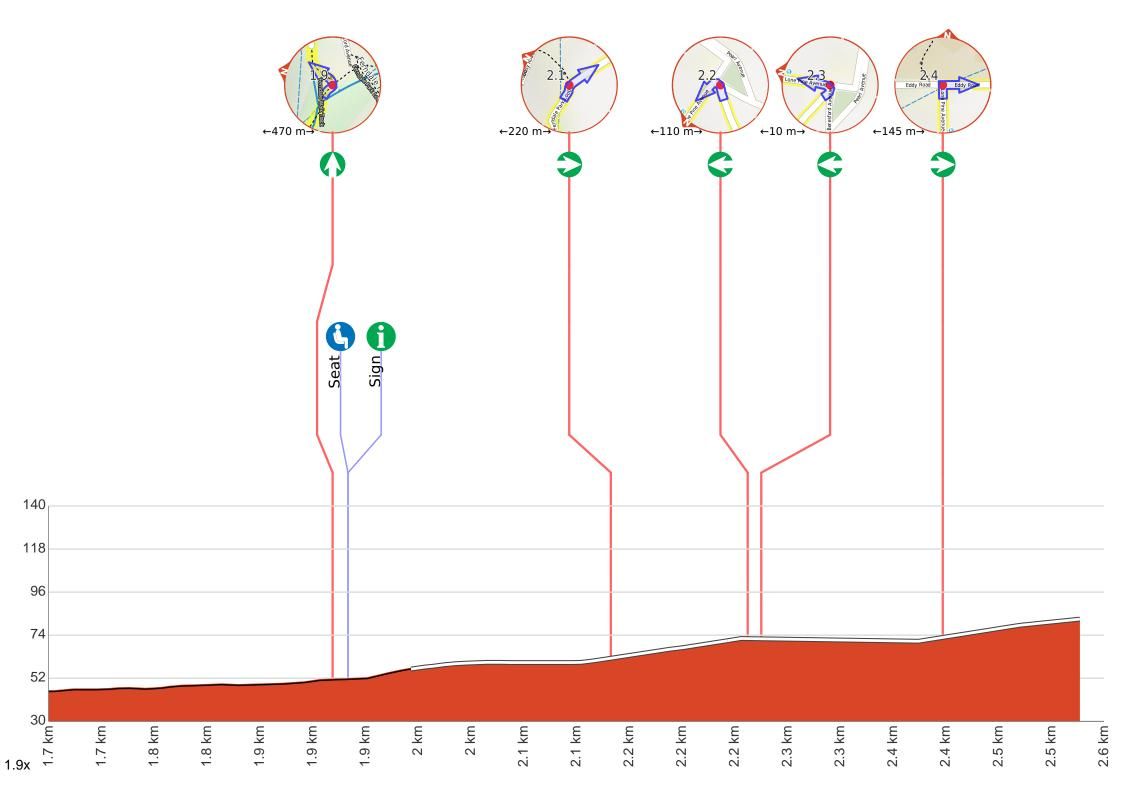
If not, change plans and stay safe. It is okay to delay and ask people for help.

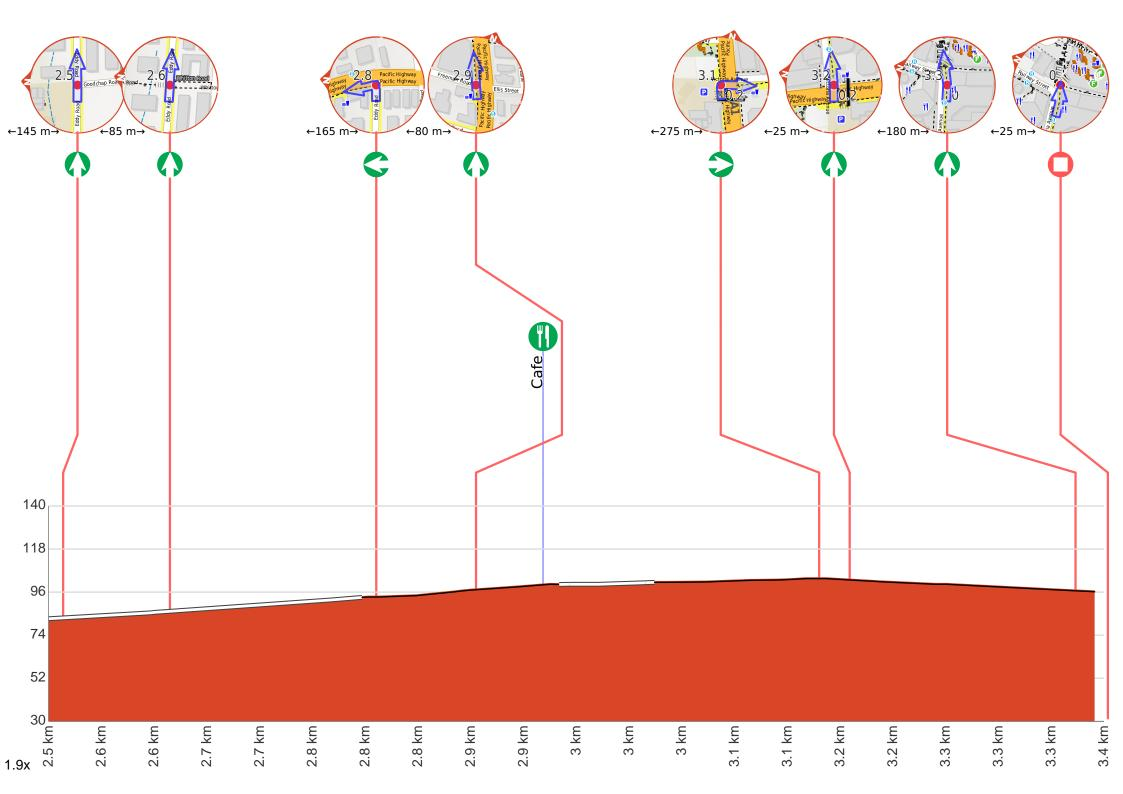












Getting started: From Chatswood Train Station, this walk exits the station onto Victoria Ave. The walk then continues up Victoria Ave, passing Chatswood RSL on the left. This walk continues to the Pacific Highway where it crosses over the at a pedestrian crossing or the foot bridge near by.

From the intersection, this walk heads north up the Pacific Highway, to turn left onto Western Way. The walk continues down Western Way through a dogleg, turning right onto Jenkins Rd then quickly left back onto Western Way. The walk heads down Western Way to turn right onto Edgar St and to the Edgar Reserve Park with green gate.



Start



After another 25 m continue straight.



Ripple (about 125 m back from the start)., has no backrest.



King Tea Pastry (about 40 m back from the start).



There is a toilet (about 40 m back from the start). This toilet is male and female.





After another 90 m continue straight.



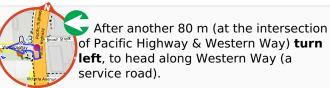
After another 55 m pass the "Citadel" (6 m on your left).

This cafe is wheelchair accessible.

Mo-Fr 07:00-15:00



Turn right.







Then head down the steps (about 10 m long)



After another 45 m pass a seat (15 m on your left).



After another 80 m pass the playground (15 m on your left).



Then pass the picnic table (9 m on your left).

At the intersection of Jenkins Street & Western Way **turn right**, to head along Jenkins Street (a residential road).



After another 45 m (at the intersection of Jenkins Street & Western Way) **turn left**, to head along Western Way (a service road).

After another 95 m (at the intersection of Edgar Street & Western Way) **turn right**, to head along Edgar Street (a residential road).



of Edgar Street & Eldora Lane) **turn left**, to head along Eldora Lane (a service road).



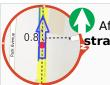
After another 10 m pass the "Bartels Park" (on your left).



Then pass the playground (on your right).



Then head through/around the gate.



After another 125 m continue straight.



After another 55 m pass a seat (7 m on your left).



After another 140 m **turn left**, to head along Park Avenue.

After another 40 m (at the intersection of Ferndale Walk Track & Park Avenue) turn right, to head along Ferndale Walk Track (a walking track).

After another 20 m head through/around the gate.

After another 130 m continue straight, to head along Ferndale Walk Track.

After another 35 m continue straight, to head along Ferndale Walk Track.



Then cross the stepping stones (about 8 m long)

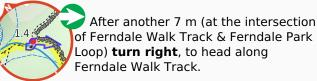


After another 25 m continue straight, to head along Ferndale Walk Track.

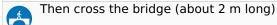
After another 20 m pass the sign (9 m on your right).



After another 20 m cross the bridge (about 6 m long)



After another 440 m cross the stepping stones.



After another 30 m (at the intersection of Ferndale Park Loop & Ferndale Walk Track) **continue straight**, to head along Ferndale Walk Track.

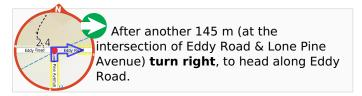
After another 10 m pass a seat (on your right).

Then pass the sign (on your right).



After another 110 m **turn left**, to head along Beresford Avenue.

After another 10 m (at the intersection of Pearl Avenue & Beresford Avenue) turn left, to head along Lone Pine Avenue.



After another 145 m (at the intersection of Goodchap Road & Eddy Road) **continue straight**, to head along Eddy Road.

After another 80 m **continue straight**, to head along Eddy Road.

After another 4 m (at the intersection of Eddy Road & Whitton Road) continue straight, to head along Eddy Road.

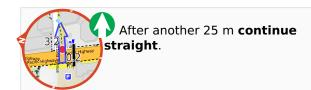


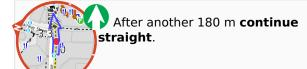
After another 135 m pass the "Allure Cafe" (6 m on your left).





After another 275 m **turn right**.







After another 25 m come to the end.