

## Strzelecki Peaks









Starting just off Trousers Point Road, 12.5km from Whitemark, Strzelecki National Park, this walk leads to Mount Strzelecki via the Strzelecki Peaks Walk. The large granite massifs of Strzelecki National Park were formed during a major continental collision in eastern Australia, approximately 370 million years ago and dominate the southern part of Flinders Island. The steep uphill walk climbs through ferns, she-oak stands and wildflower heath to the summit of the 756m granite mountain, from where there are breathtaking views over mainland Tasmania on a clear day. The nearest facilities are located 3.5km away at Trousers Point, and include toilets, drinking water, gas barbecues, picnic tables and campsites. While the steep climb involves plenty of physical exertion, it isn't technically difficult. The summit can be cold and windy, so bring some warm clothing. Let us begin by acknowledging the Traditional Custodians of the land on which we travel today, and pay our respects to their Elders past and present.





Class 4 of 6 Rough track, where fallen trees and other obstacles are likely	
Quality of track	Formed track, with some branches and other obstacles (3/6)
Gradient	Very steep (4/6)
Signage	Directional signs along the way (3/6)
Infrastructure	Limited facilities, not all cliffs are fenced (3/6)
Experience Required	Some bushwalking experience recommended (3/6)
Weather	Storms may impact on navigation and safety (3/6)



## Getting to the start: From

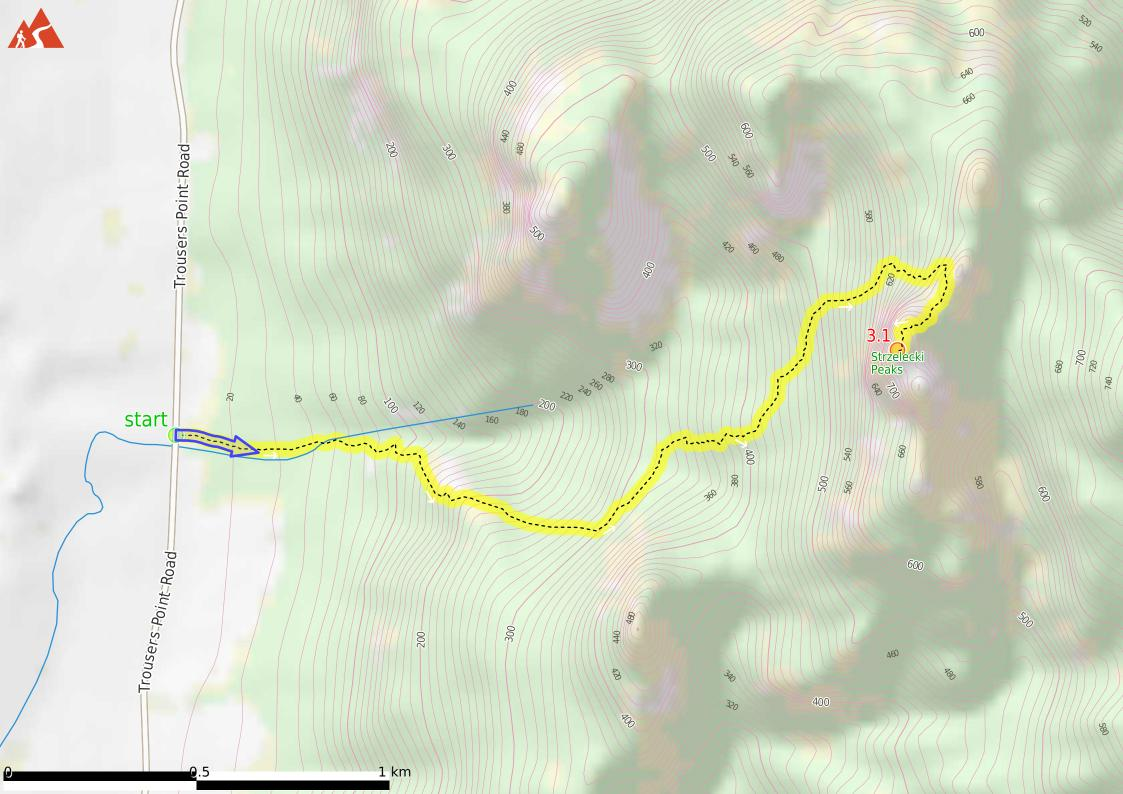
- Turn on to Main Street then drive for 19.7 km
- Turn left onto Trousers Point Road, C806 and drive for another 6.3 km

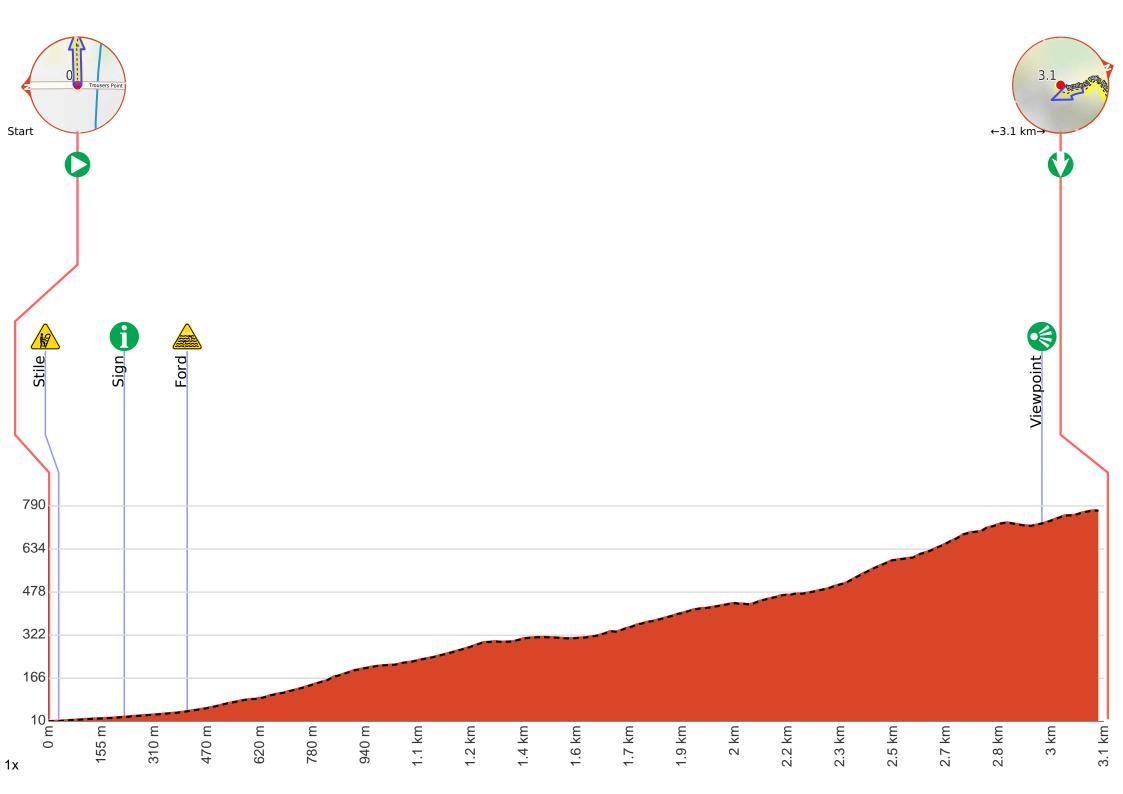
## Before you start any journey ensure you;

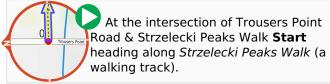
- Tell someone you trust where you are going and what to do if you are late returning
- · Have adequate equipment, supplies, skills & knowledge to undertake this journey safely
- Consider weather forecasts, park/track closures & fire dangers
- Can respond to emergencies & call for help at any point
- Are healthy and fit enough for this journey

If not, change plans and stay safe. It is okay to delay and ask people for help.











After 30 m climb over the stile.



After another 195 m pass the sign (9 m on your right).



After another 185 m cross the ford.



After another 2.5 km come to the viewpoint (25 m on your right).



(Strzelecki Peaks) Continue another 195 m to find the end. Then turn around here and retrace the main route for 3.1 km to get back to the start.



"Strzelecki Peaks".