

Mount Dalrymple

ጵ 6 h to 8 h



Starting near the end of Dalrymple Road, Dalrymple Heights, this walk takes you to the summit of Mount Dalrymple via a singular track, crossing multiple creeks along the way. You can expect a truly panoramic view over the whole hinterland around you that will make this journey worthwhile. Hike through a forest that looks so ancient you may lose your sense of time and feel like you'll run into a velociraptor as you turn a corner. Strangler figs and all kinds of majestic plants add to the scenery as well. There are heaps of leeches in the area due to the humidity, so cover yourself well and bring insect repellent. Take lots of water and also consider wearing hiking boots with ankle support. Let us begin by acknowledging the Traditional Custodians of the land on which we travel today, and pay our respects to their Elders past and present.





Getting to the start: From Peak Downs Highway, 70

- Turn on to then drive for 69.7 km
- Turn right onto Bee Creek Road and drive for another 45 m
- Continue onto Cummings Street and drive for another 20.5 km

Storms may impact on navigation and safety (3/6)

Before you start any journey ensure you;

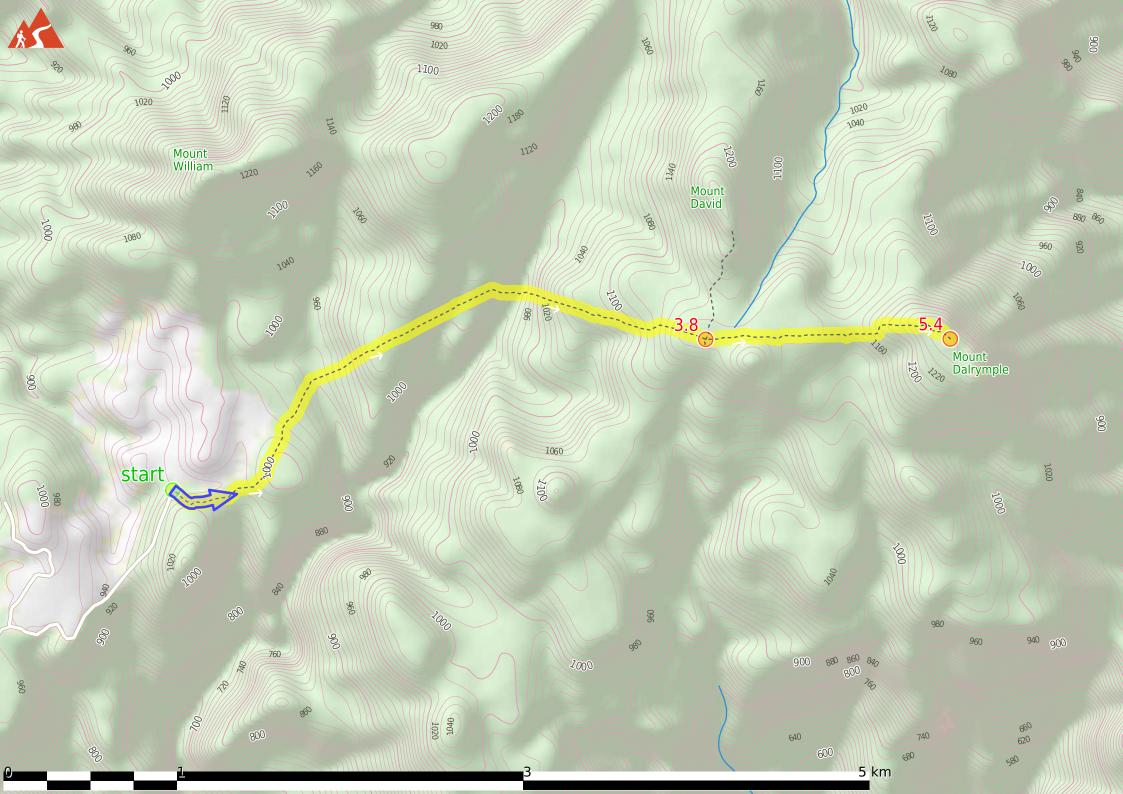
- Tell someone you trust where you are going and what to do if you are late returning
- Have adequate equipment, supplies, skills & knowledge to undertake this journey safely

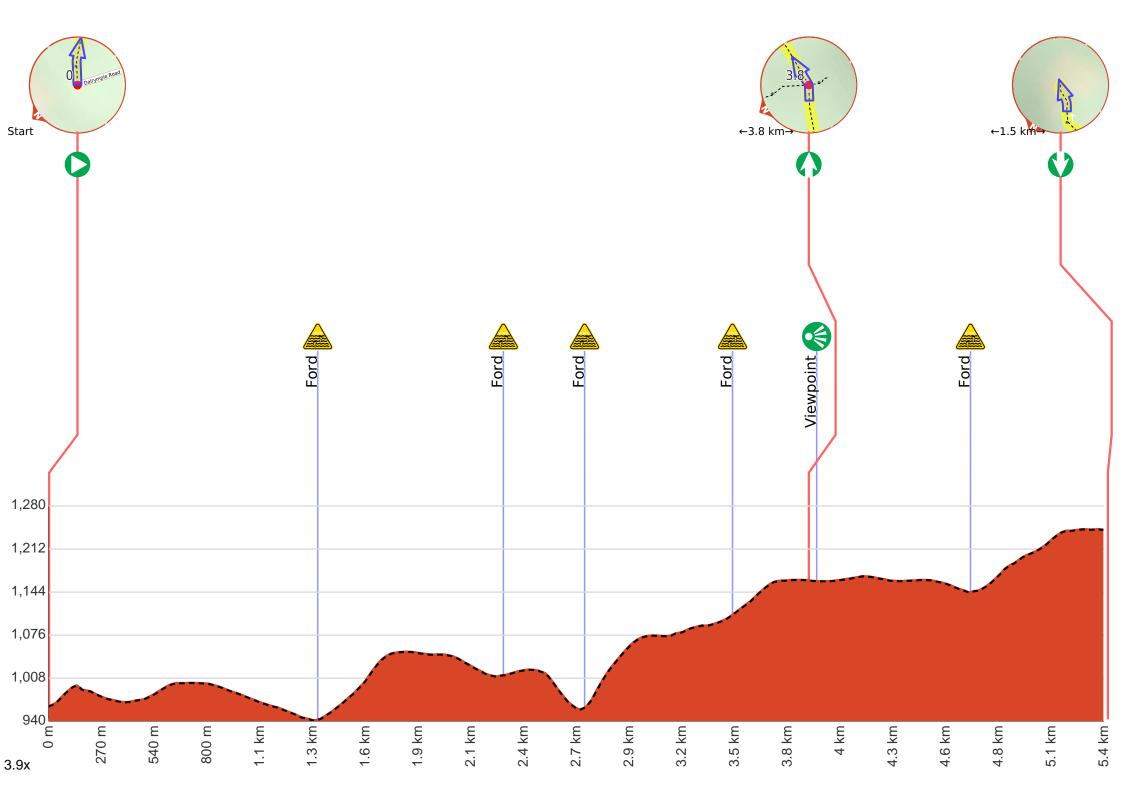
Weather

- Consider weather forecasts, park/track closures & fire dangers
- Can respond to emergencies & call for help at any point
- Are healthy and fit enough for this journey
- If not, change plans and stay safe. It is okay to delay and ask people for help.

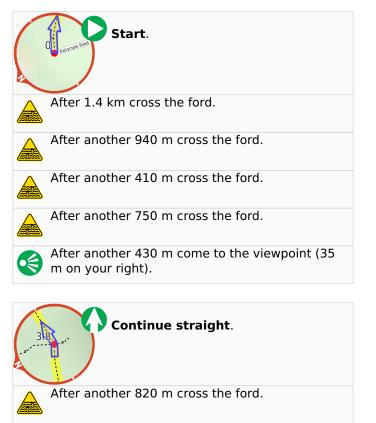


Bushwalking is fun but also can be dangerous. All information here is general and your personal and specific situation needs to be considered. You need to be prepared to cope with all kinds of errors and/or omissions. Neither the authors nor publishers accept responsibility for any inconvenience, loss or injury sustained. © bushwalk.com. The maps and some text in this document are generated using Open Database Licenced data © OpenStreetMap contributors and other sources.





Getting started: From the intersection near the end of Dalrymple Road(across Fredricksons Farm), head southeast along the dirt track, moving almost perpendicularly away from Dalrymple Road. After about 140 metres, follow the track as it veers left to continue along the Mount Dalrymple Track. Keep an eye out for pink ribbons/tape and spray paint on trees, retrace your steps if you don't see them for a while.



After another 700 m come to "Mount Dalrymple".

