

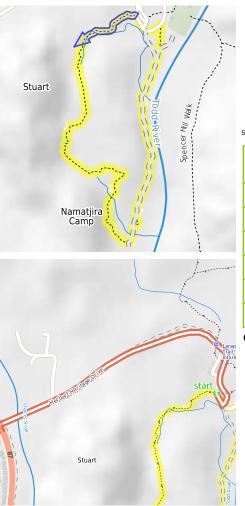


★ 45 min to 1 h 30 min
承 20 min to 45 min





Starting from Herbert Heritage Drive, Stuart, this circuit walk explores the southern parts of Alice Springs Telegraph Station Historical Reserve via the Bradshaw Walk and Riverside Walk tracks, crossing branches off Todd River multiple times along the day. A well marked-flat track hugging the seasonal river, this walk can make for a great regular cardio trip as well as a leisurely stroll to escape modern life. The dry terrain is home to kangaroos and various bird species which you can spot if lucky. There's not much shade in the area, but try to have a peaceful picnic under a gum tree if you manage to find a good spot. Bring lots of water, wear a hat and apply sunscreen to protect yourself well from the sunlight. A fly net may come in handy as well. Let us begin by acknowledging the Traditional Custodians of the land on which we travel today, and pay our respects to their Elders past and present.





Class 2 of 6 Clear and well formed track or trail	
Quality of track	Clear and well formed track or trail (2/6)
Gradient	Flat, no steps (1/6)
Signage	Clearly signposted (2/6)
Infrastructure	Generally useful facilities (such as fenced cliffs and seats) (2/6)
Experience Required	No experience required (2/6)
Weather	Weather generally has little impact on safety (2/6)

Getting to the start: From Stuart Highway, 87

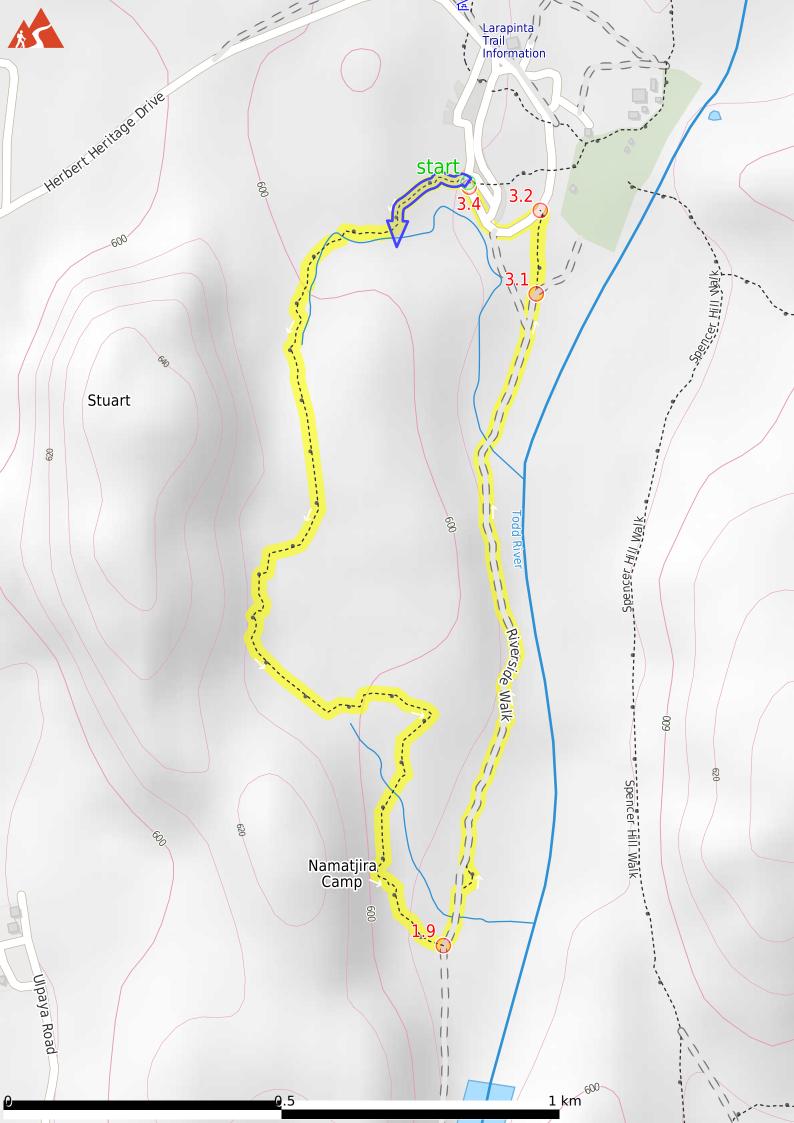
- Turn on to then drive for 10 m
- Continue onto Herbert Heritage Drive and drive for another 1.3 km
- Turn right and drive for another 360 m

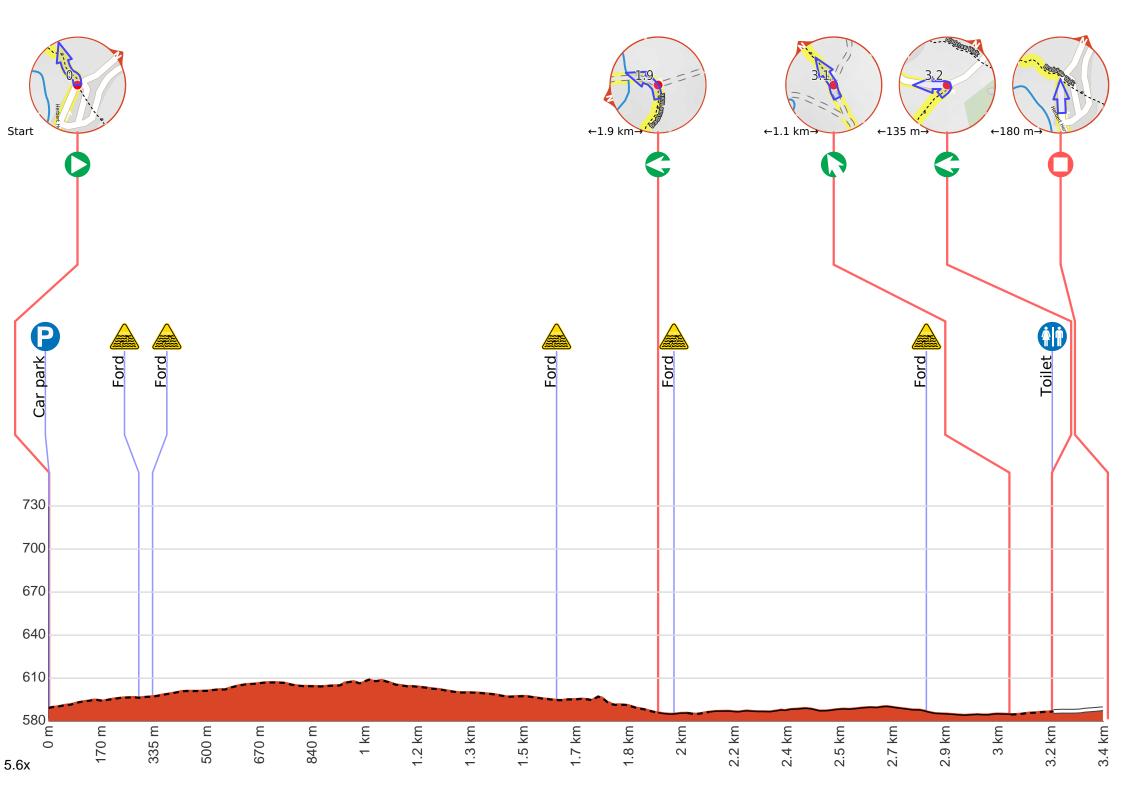
Before you start any journey ensure you;

- Tell someone you trust where you are going and what to do if you are late returning
- Have adequate equipment, supplies, skills & knowledge to undertake this journey safely
- Consider weather forecasts, park/track closures & fire dangers
- Can respond to emergencies & call for help at any point
- Are healthy and fit enough for this journey
- If not, change plans and stay safe. It is okay to delay and ask people for help.



Bushwalking is fun but also can be dangerous. All information here is general and your personal and specific situation needs to be considered. You need to be prepared to cope with all kinds of errors and/or omissions. Neither the authors nor publishers accept responsibility or liability for any inconvenience, loss or injury sustained. © bushwalk.com. The maps and some text in this document are generated using Open Database Licenced data e^{-0} OpenStreetMap contributors and other sources.





Getting started: From Herbert Heritage Drive (1.11km east of intersection with Stuart Highway), head along the distinctly coloured (darker red) walking track and pass by a small signpost with a blue arrow on it, moving directly away from the road. Follow the said track (Bradshaw Walk) as it meanders westward to continue along Bradshaw & Riverside Circuit(counterclockwise).





After 285 m cross the ford.

Find the car park at the start.



After another 45 m cross the ford.



After another 1.3 km cross the ford.



After another 325 m (at the intersection of Riverside Walk & Bradshaw Walk) **turn left**, to head along Riverside Walk (a highway|cycleway).

Start heading along *Bradshaw Walk*.





After another 800 m cross the ford.



