

20 min to 40 min

## Olympian Lookout (Dharug & Gundungurra Country)







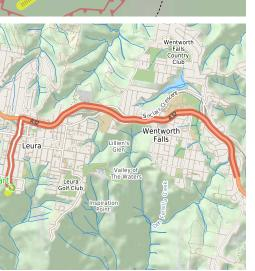
This short walk from Leura descends many steps as it heads down to the top of the escarpment, overlooking the Jamison Valley. The lookout is fenced and there is an bench seat to enjoy the view from. Let us begin by acknowledging the Dharug & Gundungurra people, Traditional Custodians of the land on which we travel today, and pay our respects to their Elders past and present.



Class 3 of 6 Formed track, with some branches and other obstacles	
Quality of track	Smooth and hardened path (1/6)
Gradient	Short steep hills (3/6)
Signage	Clearly signposted (1/6)
Infrastructure	Generally useful facilities (such as fenced cliffs and seats) (1/6)
Experience Required	No experience required (1/6)
Weather	Weather generally has little impact on safety (1/6)

## Getting to the start: From Great Western Highway, A32

- Turn on to then drive for 175 m
- Turn sharp left onto Station Street and drive for another 10 m
- Turn right onto Great Western Highway, A32 and drive for another 3.9 km
- Keep left onto Alexandra Terrace and drive for another 500 m
- At roundabout, take exit 1 onto Leura Mall, BMD and drive for another 165 m
- At roundabout, take exit 2 onto Leura Mall, BMD and drive for another 215  $\ensuremath{\mathsf{m}}$
- At roundabout, take exit 2 onto Leura Mall, BMD and drive for another 1.2 km
- Turn left onto Olympian Parade, BMD and drive for another 125 m
- Turn right onto Olympian Place and drive for another 6 m

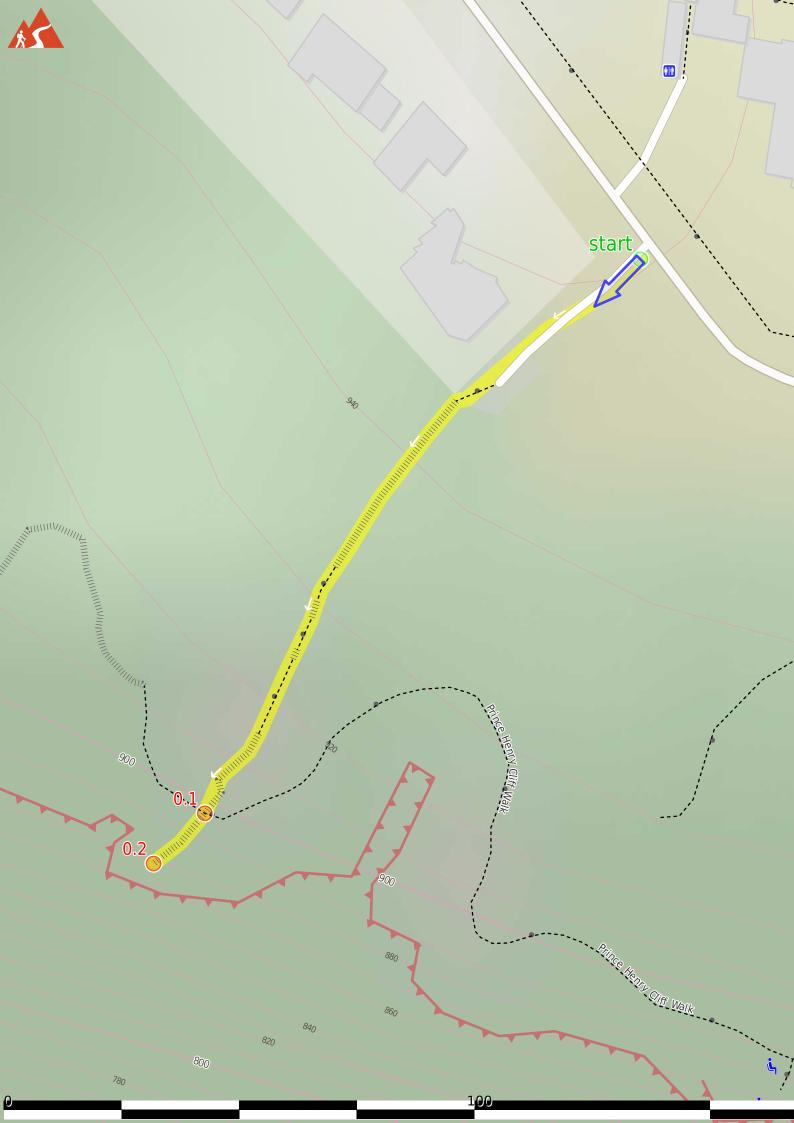


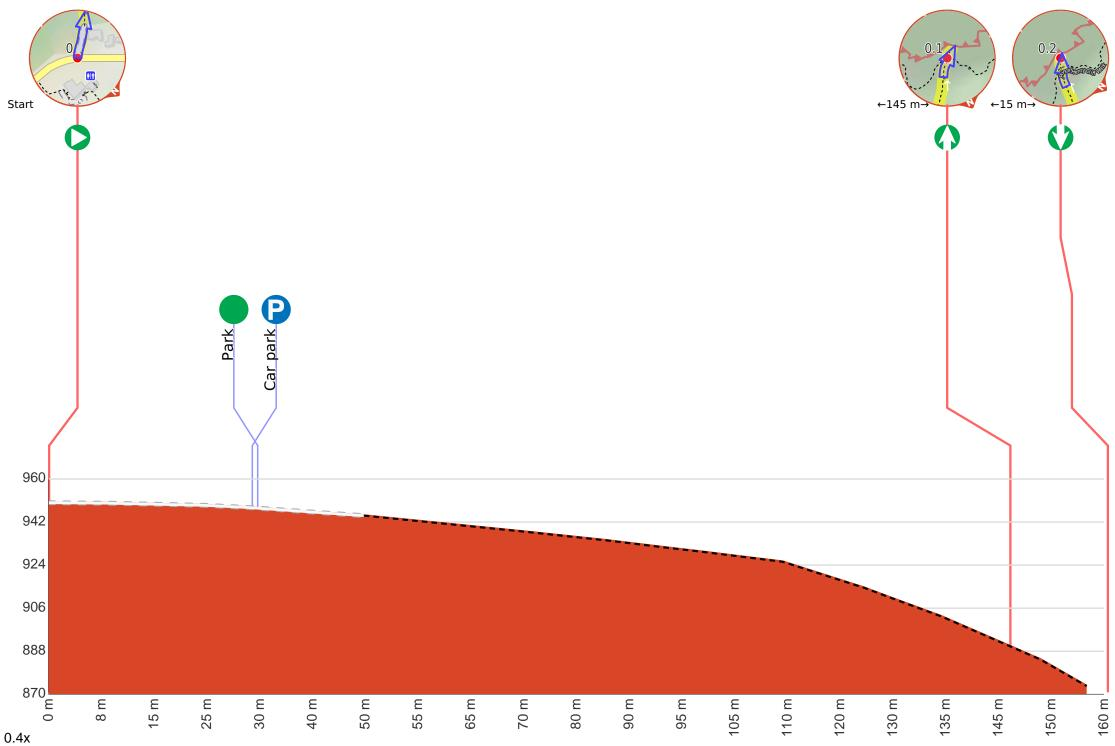
## Before you start any journey ensure you;

- Tell someone you trust where you are going and what to do if you are late returning
- Have adequate equipment, supplies, skills & knowledge to undertake this journey safely
- Consider weather forecasts, park/track closures & fire dangers
- Can respond to emergencies & call for help at any point
- Are healthy and fit enough for this journey
- If not, change plans and stay safe. It is okay to delay and ask people for help.

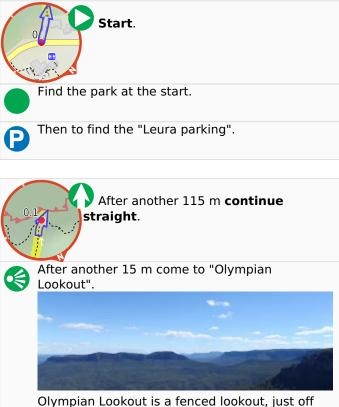


Bushwalking is fun but also can be dangerous. All information here is general and your personal and specific situation needs to be considered. You need to be prepared to cope with all kinds of errors and/or omissions. Neither the authors nor publishers accept responsibility or liability for any inconvenience, loss or injury sustained.





**Getting started:** From Olympian Parade (next to Leuralla Public Gardens Amphitheatre), this walk follows the 'Olympian Rock' sign along the wide trail (Olympian PI), alongside the white fence (to the left). Soon the walk starts heading down a long set of concrete stairs to the intersection with the Prince Henry Cliff Walk at Olympian Rock (and a 'Blue Moutains National Park' sign).



Olympian Lookout is a fenced lookout, just off the Prince Henry Cliff Walk, near Olympian Pde in Leura. The lookout is on a sloped, natural sandstone surface and has some steps cut to help improve access. The lookout is right at the edge of the cliff and provides a great view across the Jamison Valley, out to Mount Solitary. The 'back' of the Three Sisters, and also Narrow Neck, are both visible on the right, and Sublime Point on the left.

