Tommys Rock Lookout and Walking Track



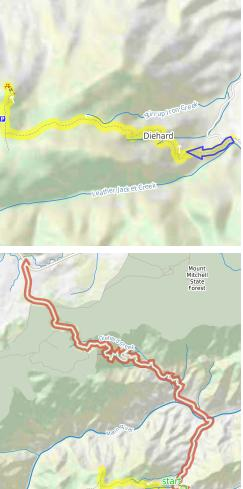
3 h 30 min to 4 h 30 min







This steep walk in Mann River Nature Reserve will take you to a summit with amazing views over The Great Dividing Range. Let us begin by acknowledging the Ngoorabul people, Traditional Custodians of the land on which we travel today, and pay our respects to their Elders past and present.





Quality of track	Formed track, with some branches and other obstacles (3/6)
Gradient	Short steep hills (3/6)
Signage	Minimal directional signs (4/6)
Infrastructure	Limited facilities (such as cliffs not fenced, significant creeks not bridged) (4/6)
Experience Required	Some bushwalking experience recommended (3/6)
Weather	Foretasted & unexpected storms and severe weather may impact on navigation and safety (4/6)

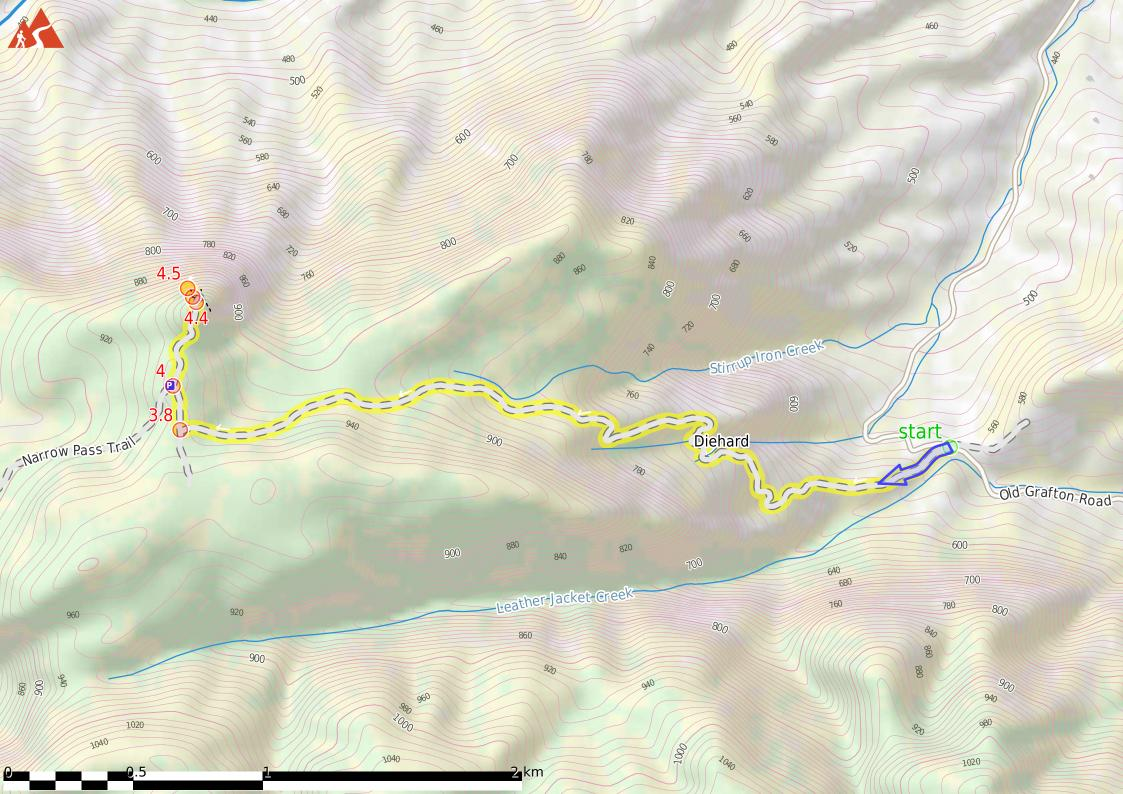
Getting to the start: From Gwydir Highway, B76

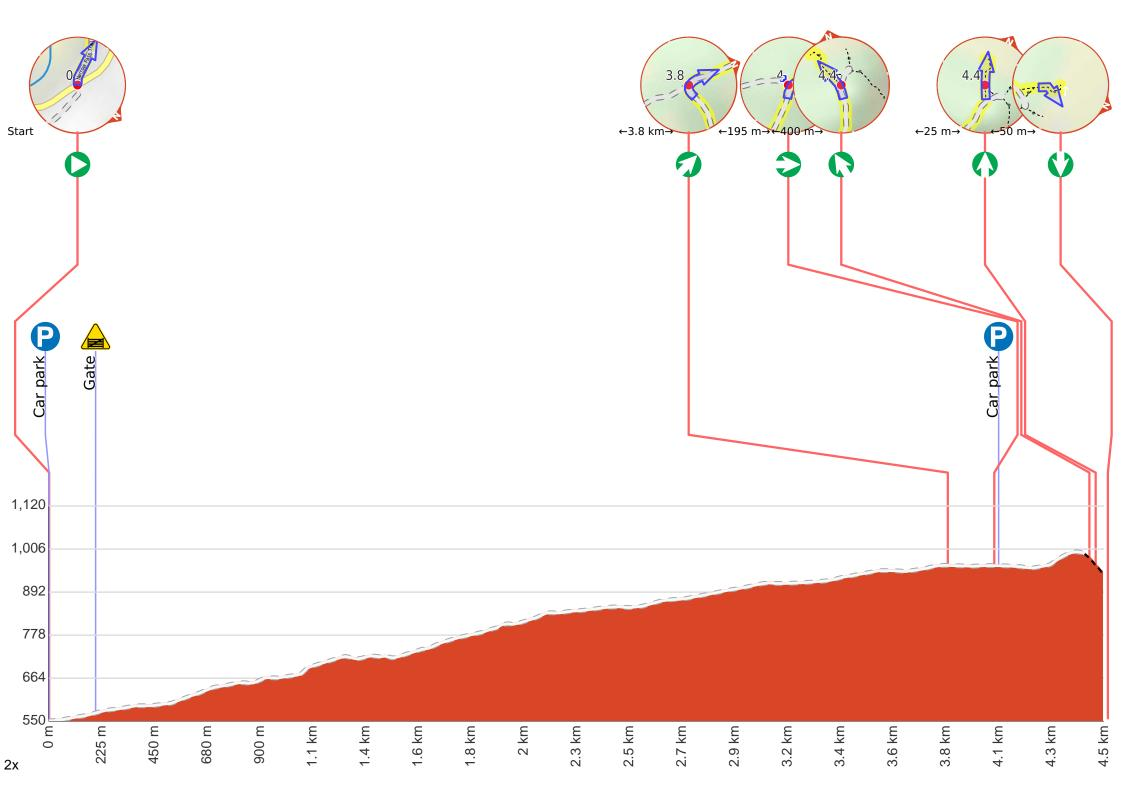
- Turn on to Old Grafton Road then drive for 16.9 km
- Turn sharp right onto Narrow Pass Trail and drive for another 6 m

Before you start any journey ensure you;

- Tell someone you trust where you are going and what to do if you are late returning
- · Have adequate equipment, supplies, skills & knowledge to undertake this journey safely
- Consider weather forecasts, park/track closures & fire dangers
- Can respond to emergencies & call for help at any point
- Are healthy and fit enough for this journey
- If not, change plans and stay safe. It is okay to delay and ask people for help.

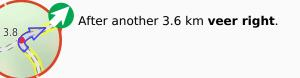


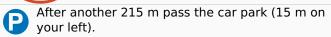




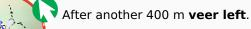

















Then come to the "Tommy's Lookout" (on your right).



Turn around here and retrace the main route for 4.5 km to get back to the start.