

10 min to 15 min

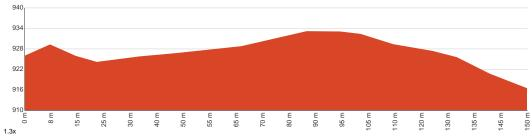


Solitary Restaurant to Jamieson Lookout (Dharug & Gundungurra Country)





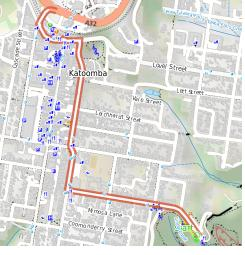
Starting near Solitary Restaurant in Leura, this walk heads into the bush passing Echo Tree Lookout. The track the follows the Prince Henry track to Federal Pass, soon coming to Jamiesons Lookout. Jamiesons Lookout provides a great view across the valley, with a bench seat to help you rest and take it in. Consider starting or ending the walk with a snack at Solitary Restaurant. Let us begin by acknowledging the Dharug & Gundungurra people, Traditional Custodians of the land on which we travel today, and pay our respects to their Elders past and present.



Class 3 of 6 Formed track, with some branches and other obstacles	
Quality of track	Clear and well formed track or trail (2/6)
Gradient	Short steep hills (3/6)
Signage	Clearly signposted (1/6)
Infrastructure	Generally useful facilities (such as fenced cliffs and seats) (1/6)
Experience Required	No experience required (1/6)
Weather	Weather generally has little impact on safety (1/6)

Getting to the start: From

- Turn on to Bathurst Road, BMD then drive for 165 m
- At roundabout, take exit 1 onto Gang Gang Street, BMD and drive for another 105 m
- Turn right onto Lurline Street, BMD and drive for another 800 m
- Turn left onto Merriwa Street and drive for another 530 m
- · Continue onto Cliff Drive, BMD and drive for another 240 m

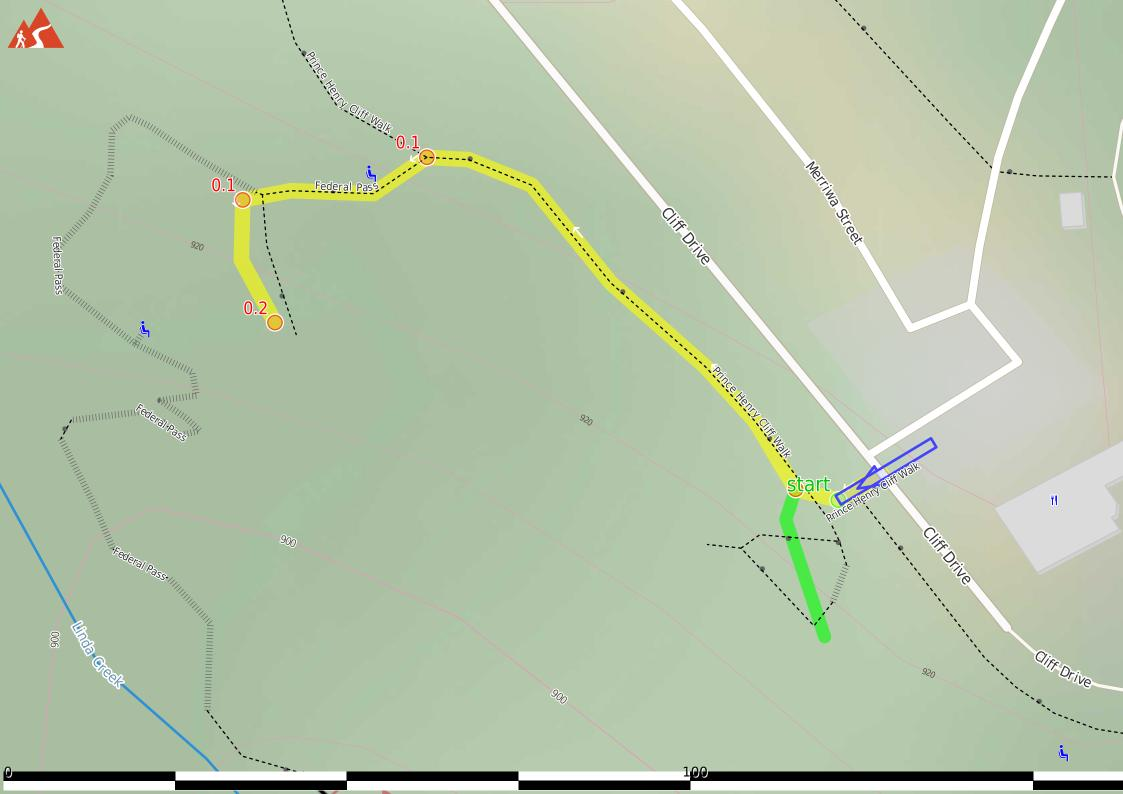


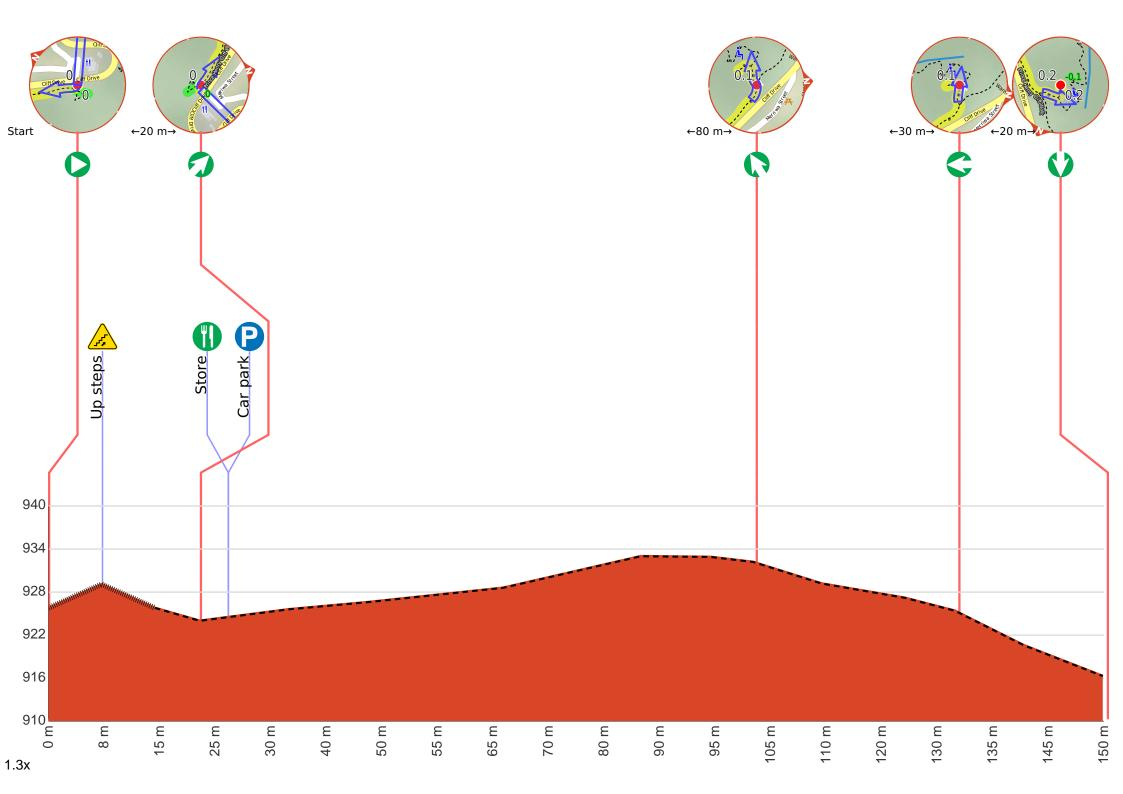
Before you start any journey ensure you;

- Tell someone you trust where you are going and what to do if you are late returning · Have adequate equipment, supplies, skills & knowledge to undertake this journey safely
- Consider weather forecasts, park/track closures & fire dangers
- · Can respond to emergencies & call for help at any point
- Are healthy and fit enough for this journey
- If not, change plans and stay safe. It is okay to delay and ask people for help.

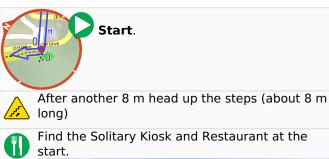


ushwalking is fun but also can be dangerous. All information here is general and your personal and specific situation needs to be considered. You need to be prepared to cope with kinds of errors and/or omissions. Neither the authors nor publishers accept responsibility or liability for any inconvenience, loss or injury sustained. bushwalk.com. The maps and some text in this document are generated using Open Database Licenced data © OpenstreetMap contributors and other sources.





Getting started: From Cliff Drive, opposite the car park behind Solitary Restaurant, this walk follows the 'Prince Henry Cliff Walk to Federal Pass' sign, down the short set of wooden steps to the intersection with the Echo Tree Lookout track.





Solitary Restaurant offers fine dining in a heritage-listed building overlooking the beautiful Jamison Valley, as well as housing a kiosk for a more casual lunch. The kiosk is open for lunch 7 days a week, from 10am to 4pm (opens 11am weekdays in winter). The kiosk provides a casual dinning experience, with breakfast foods from \$10 and lunches around \$15 per dish. The restaurant is open for lunch 7 days from 12-4.30pm, and dinner on Fridays and Saturdays from 6pm. Light lunches start from \$14, and dinners from \$55 for a mouth-watering 2 course meal. Contact details - 90 Cliff Drive, Leura Falls Ph: 02 4782 1164.

Find the Leura parking at the start.

Ρ

Start of an optional side trip: An optional side trip to Echo Tree Lookout.



Turn around and retrace your steps back the 25 m to the main route.

Back at the main route continue straight and follow on from the 20 m waypoint.







(Jamieson Lookout) Continue another 20 m to find the end. Then turn around here and retrace the main route for 150 m to get back to the start. "Jamieson Lookout".

•

Jamieson Lookout is a fenced lookout at the east end of the Federal Pass track, and just off Prince Henry Cliff Walk. The lookout has a bench seat and provides great views up the Jamison Valley, along Kings Tableland escarpment and past Mount Solitary. The lookout is perched up on a large rock buttress, giving views unobscured by trees.