

## 1 h 15 min to 1 h 30 min









This walk takes you from the Grand Arch along the surreal Blue Lake, following the hillside downstream to the old Jenolan Caves Hydroelectric Station. The track is dotted with magnificent views of Carlotta's Arch and the top of the Grand Arch. The circuit-style walk brings you underneath the bridge and back to the amazing Grand Arch. Let us begin by acknowledging the Wiradjuri & Gundungurra people, Traditional Custodians of the land on which we travel today, and pay our respects to their Elders past and present.

227 m 210 m

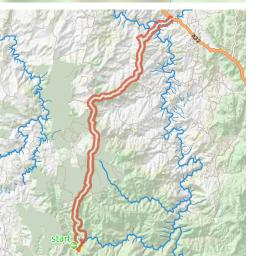


-	Class 3 of 6 Formed track, with some branches and other obstacles	
/	Quality of track	Clear and well formed track or trail (2/6)
	Gradient	Short steep hills (3/6)
	Signage	Clearly signposted (1/6)
	Infrastructure	Limited facilities, not all cliffs are fenced (3/6)
	Experience Required	No experience required (1/6)
	Weather	Weather generally has little impact on safety (1/6)
	Catting to the start Frame Creat Mastern Highway A22	

Getting to the start: From Great Western Highway, A32

• Turn on to then drive for 105 m

Turn slight left onto Jenolan Caves Road, 1 and drive for another 45.7 km



## Before you start any journey ensure you;

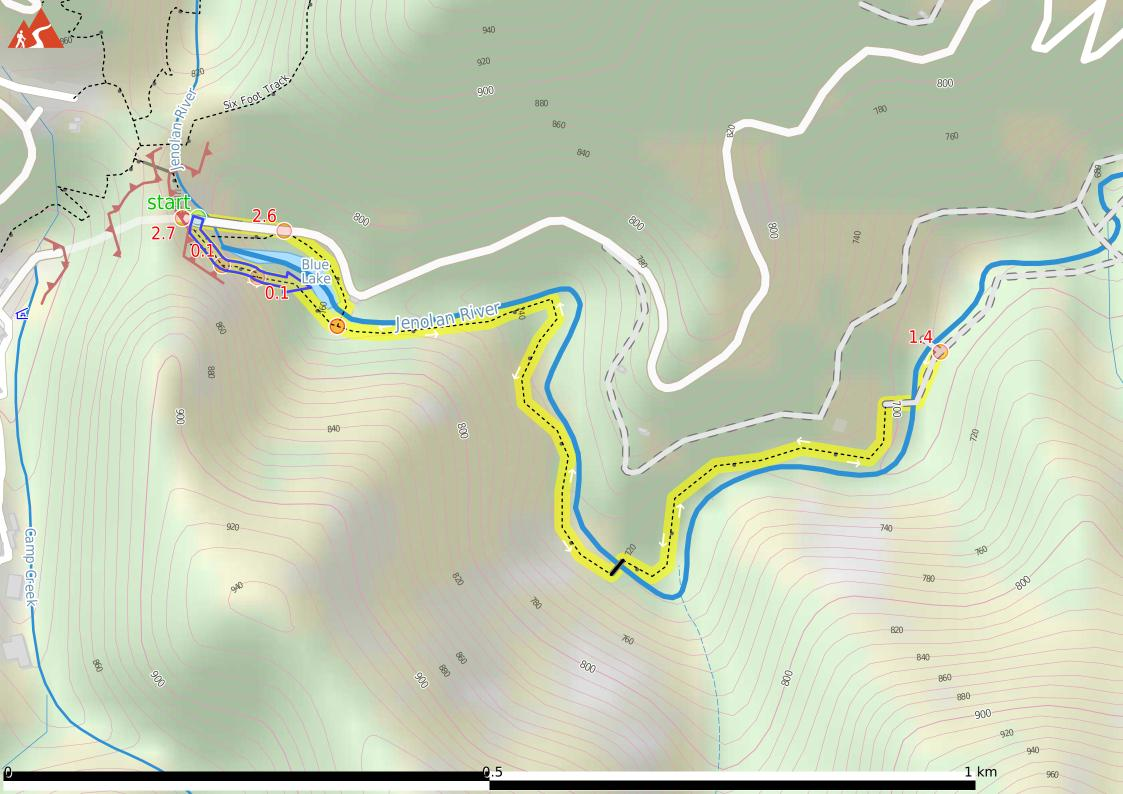
- Tell someone you trust where you are going and what to do if you are late returning
- Have adequate equipment, supplies, skills & knowledge to undertake this journey safely
- Consider weather forecasts, park/track closures & fire dangers
- $\bullet$  Can respond to emergencies & call for help at any point

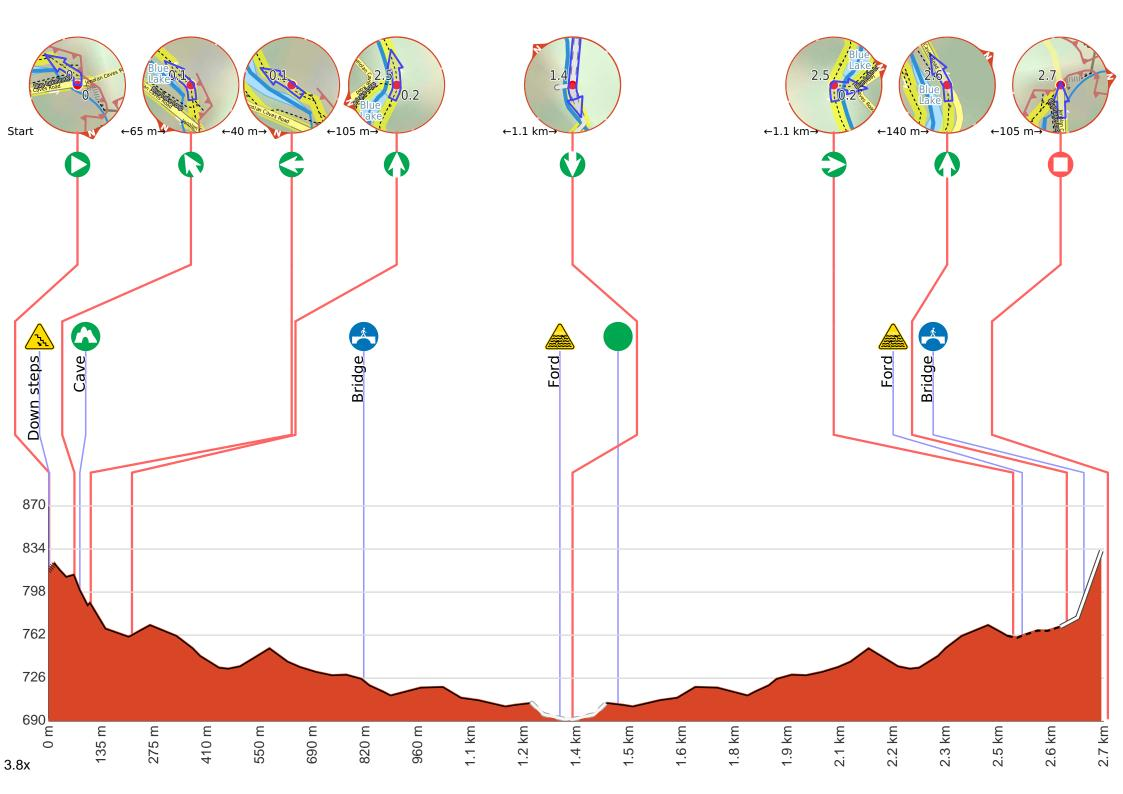
wdro Road

- Are healthy and fit enough for this journey
- If not, change plans and stay safe. It is okay to delay and ask people for help.

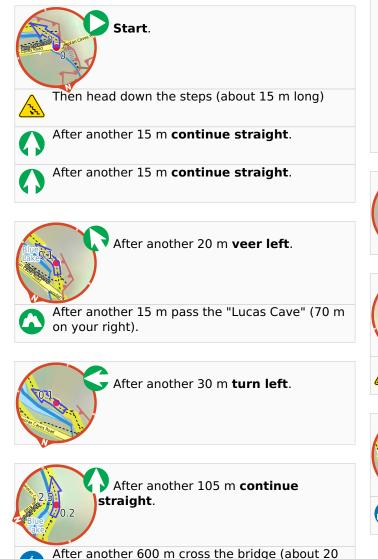


Bushwalking is fun but also can be dangerous. All information here is general and your personal and specific situation needs to be considered. You need to be prepared to cope with all kinds of errors and/or omissions. Neither the authors nor publishers accept responsibility or liability for any inconvenience, loss or injury sustained. © bushwalk.com. The maps and some text in this document are generated using Open Database Licenced data © OpenStreetMap contributors and other sources.





**Getting started:** From the eastern side of the Grand Arch, the walk heads over the road to the right of the bridge and the lake behind. The walk then tends left around the lake for approximately 40m to an intersection marked by a 'No swimming fishing or throwing stones' sign.



m lona)

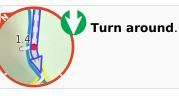


After another 490 m cross the ford.

After another 150 m find the "Jenolan Caves Hydroelectric Power Station" (15 m on your left).



Jenolan Cave Hydroelectric Power Station was originally a Leffel Wheel, built in 1889 on the Jenolan River. The building has a glass front with a light switch to show the large machinery which was once used to power Jenolan. Near the hydroelectric building, there is a nice picnic area by the weir.





After another 1.1 km **turn right**, to head along Blue Lake Loop.

After another 25 m cross the ford.



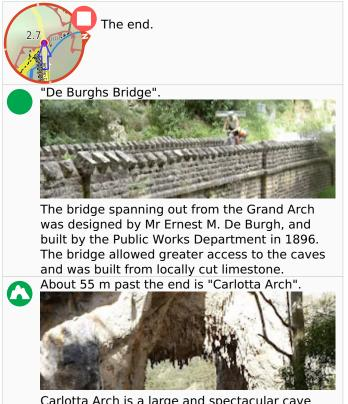
After another 115 m (at the intersection of Jenolan Caves Road & Blue Lake Loop) **continue straight**, to head along Jenolan Caves Road (a road).

After another 45 m cross the bridge

## After another 60 m come to "Blue Lake"



Blue Lake, or Lake Jenolan, is a small lake on the eastern side of the Grand Arch. The lake is fed by the River Styx and the Jenolan River. Blue Lake's intense colour comes from the refraction of light through limestone sediments.



Carlotta Arch is a large and spectacular cave remnant overlooking Blue Lake. It is believed that the arch was named in honour of a daughter of a surveyor - General P.F. Adams. Adams is credited with having taken some of the earliest photos at Jenolan.



About 65 m past the end is "Chifley Cave".