

## Tia Falls Walk (Anaiwan & Dunghutti Country)

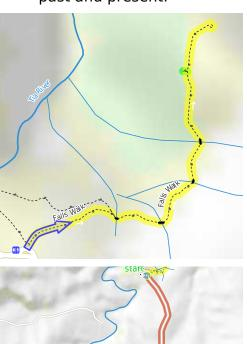


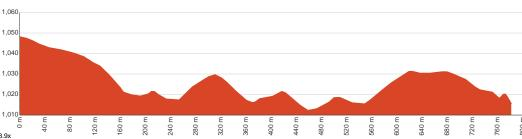






Starting from Tia Falls parking and picnic area this return walk takes you to lookouts with stunning views over the falls and Tia River gorge. Soak in the views before heading back for a picnic. A wonderful walk for families. Let us begin by acknowledging the Anaiwan & Dunghutti people, Traditional Custodians of the land on which we travel today, and pay our respects to their Elders past and present.





| Class 3 of 6 Formed track, with some branches and other obstacles |   |
|---|---|
| Quality of track  | Clear and well formed track or trail (2/6)          |
| Gradient  | Short steep hills (3/6)                             |
| Signage   | Clearly signposted (2/6)                            |
| Infrastructure  | Limited facilities, not all cliffs are fenced (3/6) |
| Experience Required   | No experience required (2/6)                        |
| Weather   | Storms may impact on navigation and safety (3/6)    |

Getting to the start: From Oxley Highway, B56

• Turn on to Tia Falls Road then drive for 5.2 km

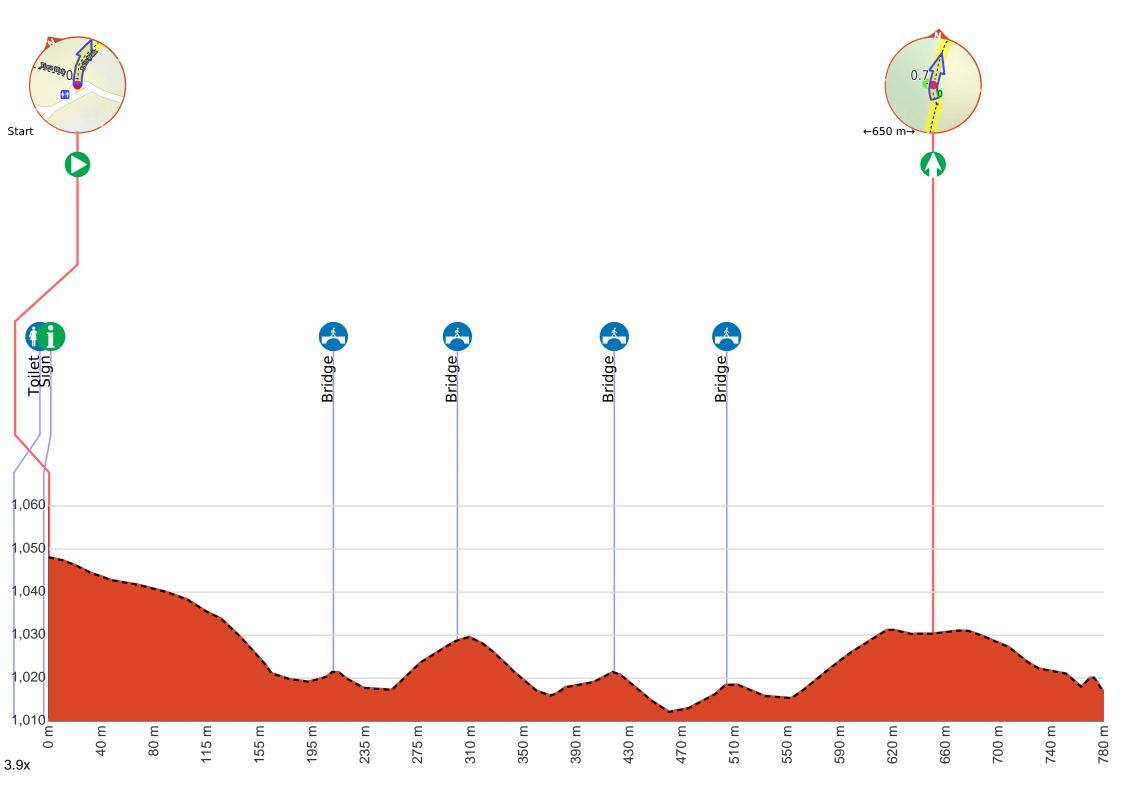
## Before you start any journey ensure you;

- Tell someone you trust where you are going and what to do if you are late returning
- · Have adequate equipment, supplies, skills & knowledge to undertake this journey safely
- Consider weather forecasts, park/track closures & fire dangers
- Can respond to emergencies & call for help at any point
- · Are healthy and fit enough for this journey

If not, change plans and stay safe. It is okay to delay and ask people for help.







**Getting started:** From the car park off Tia Falls Road (85 metres east of Tia Falls campground), head towards the slanted white signpost along the gravel/paved path. Keep right at the fork following the signage for "Tia Falls Lookout" to continue along Tia Falls Walk.



At the intersection of Tia Falls Road & Falls Walk **Start** heading along *Falls Walk* (a walking track).



There is a toilet (about 25 m back from the start).



There is a sign.



After another 15 m (at the intersection of Falls Walk & Tiara Walk) **continue straight**, to head along Falls Walk.
Keep right.



After another 195 m **continue straight**, to head along Falls Walk.



Then cross the bridge (about 5 m long)



After another 85 m cross the bridge (about 10 m long)



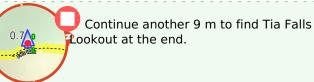
After another 105 m cross the bridge (about 6 m long)



After another 75 m cross the bridge (about 9 m long)

**Start of an optional side trip**: Side trip to Tia Falls Lookout with views over the falls.

To start this optional side trip turn left here. **Start**.





"Tia Falls Lookout".



Turn around and retrace your steps back the 9 m to the main route.



Back at the main route turn right and follow on from the 650 m waypoint.



After another 145 m continue straight, to head along Falls Walk.



After another 130 m come to "Tia Gorge View".



Turn around here and retrace the main route for 780 m to get back to the start.