

Flaxton to Ubajee



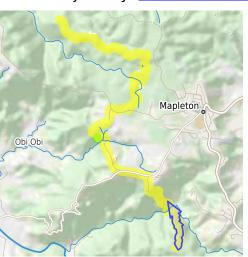






Starting from the Flaxton walkers' camp in Kondalilla National Park, this walk takes you to the Ubajee campsite via the second section of the Sunshine Hinterland Great Walk, visiting Baxter and Mapleton Falls along the way. Get ready for a cool trip in the rainforest with heaps of canopy to shelter you from the sun on a hot summer day. Combined with the classic bushland parts, this diversity of fauna is favoured by many hikers. Both waterfalls have swimming holes that you can cool off in, but Baxter Falls is relatively more secluded than Mapleton. Speaking of, you can avoid the crowds by coming early. You'll be able to hear kookaburras, owls and bellbirds as you make your way to Ubajee. Goannas can also be spotted basking in the sun or moving about along the track. Keep in mind that there may be an abundant number of leeches after recent rain. A moderate level of fitness and decent footwear is recommended. Let us begin by acknowledging the Traditional Custodians of the land on which we travel today, and pay our respects to their Elders past and present.

This is part of longer journey and can not be completed on it is own. Full journey: <u>Sunshine Coast Hinterland Great Walk</u>





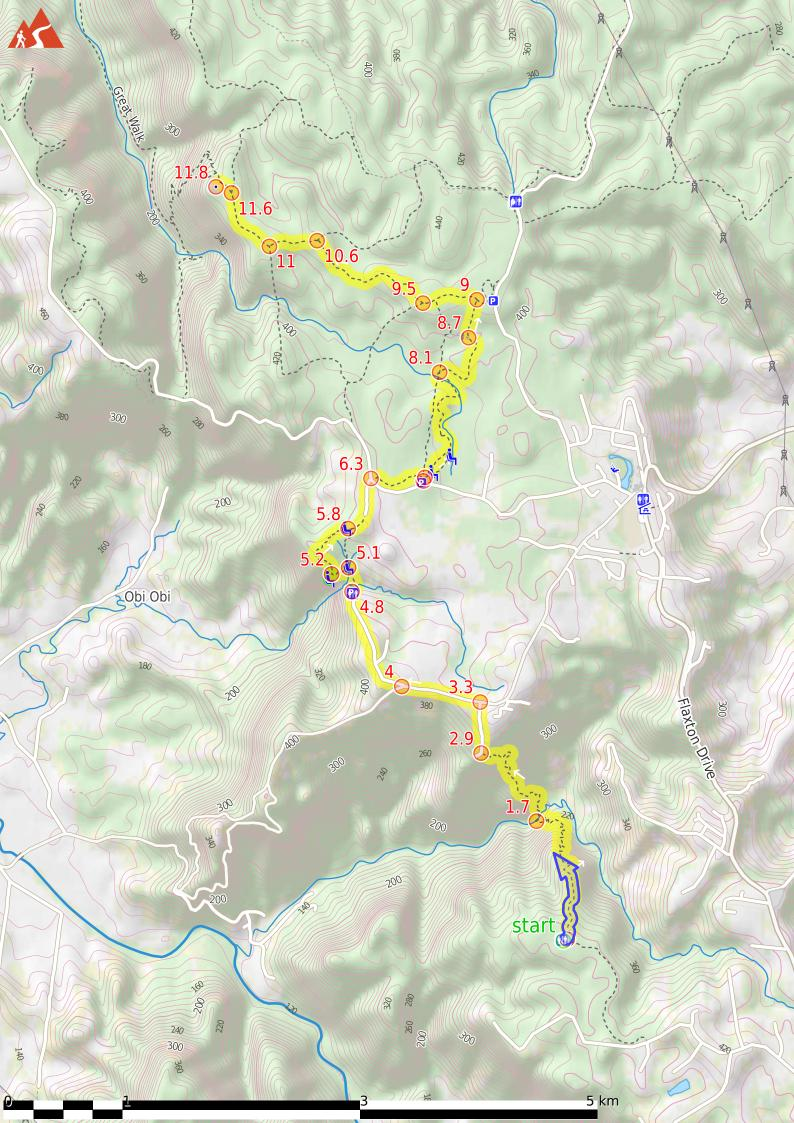
Class 4 of 6 Rough track, where fallen trees and other obstacles are likely	
Quality of track	Clear and well formed track or trail (2/6)
Gradient	Very steep (4/6)
Signage	Minimal directional signs (4/6)
Infrastructure	Generally useful facilities (such as fenced cliffs and seats) (2/6)
Experience Required	Moderate level of bushwalking experience recommended (4/6)
Weather	Storms may impact on navigation and safety (3/6)

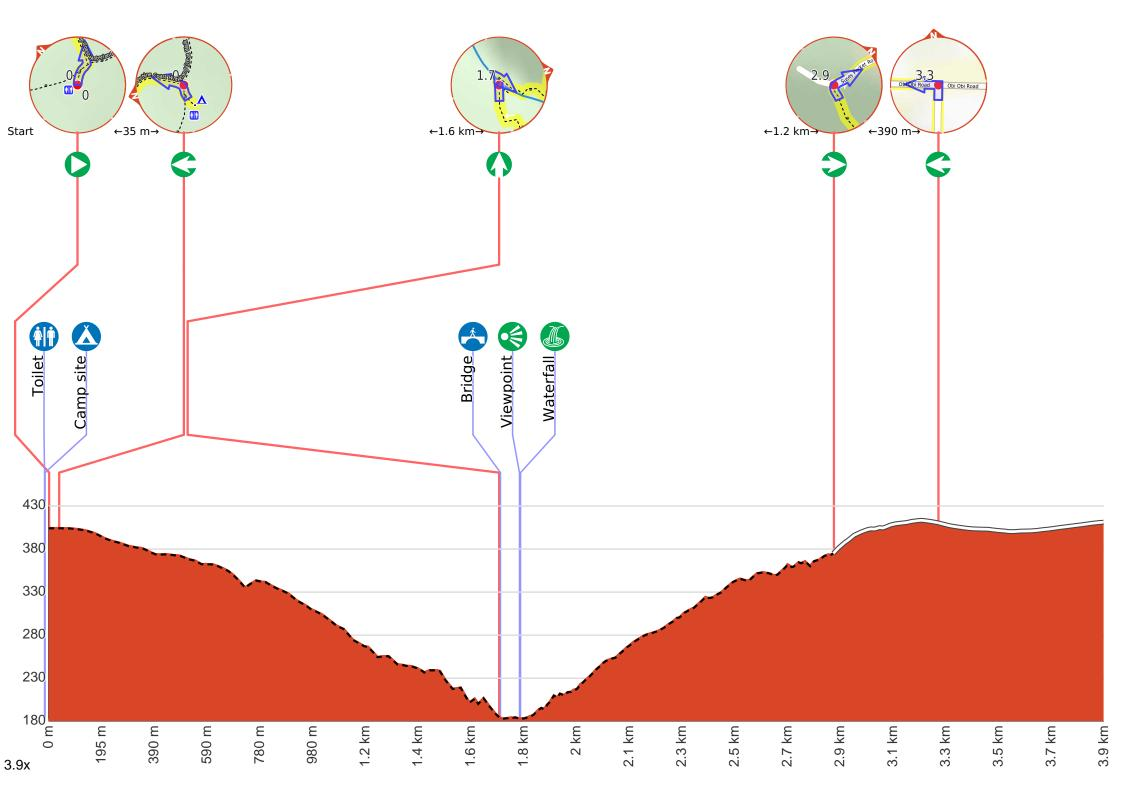
Before you start any journey ensure you;

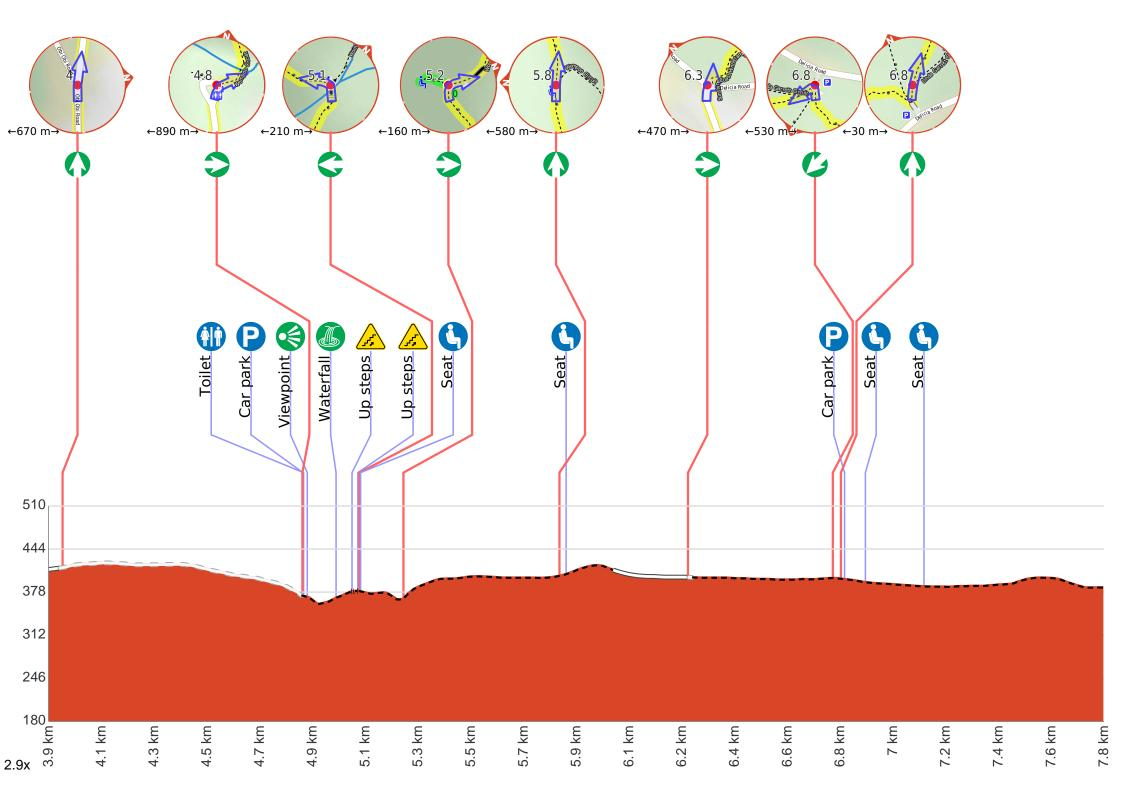
- Tell someone you trust where you are going and what to do if you are late returning
- · Have adequate equipment, supplies, skills & knowledge to undertake this journey safely
- Consider weather forecasts, park/track closures & fire dangers
- Can respond to emergencies & call for help at any point
- · Are healthy and fit enough for this journey

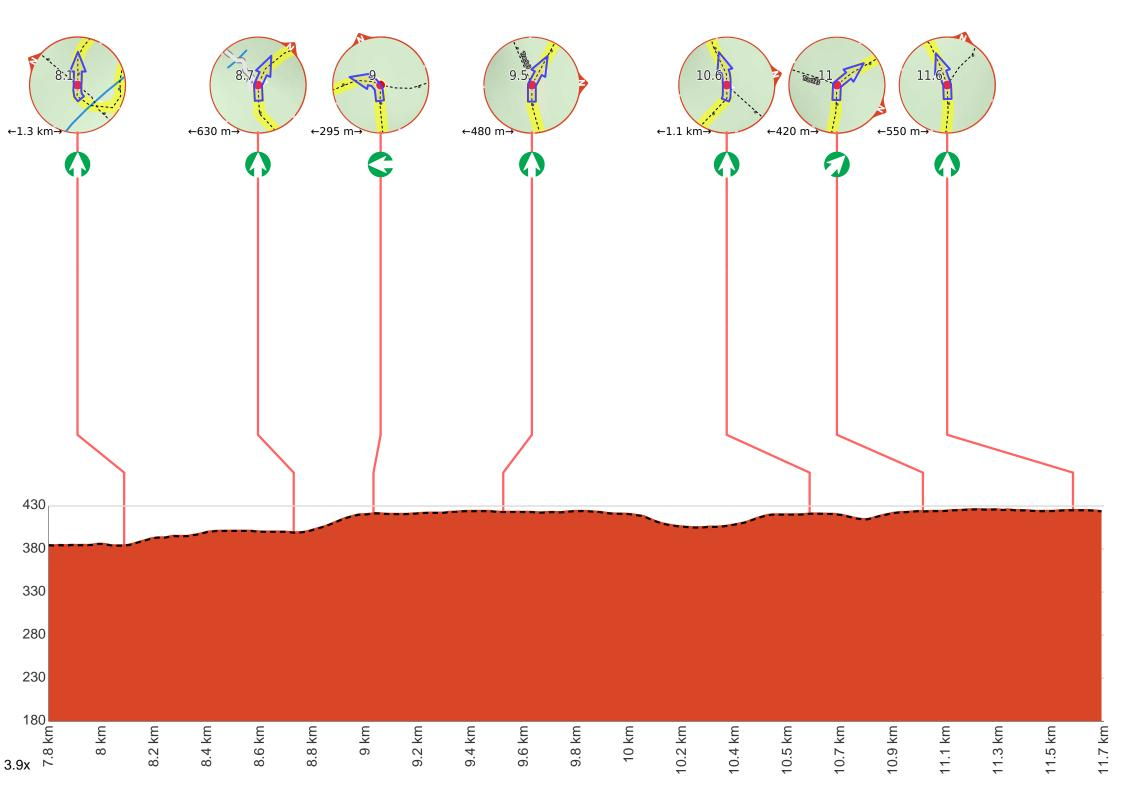
If not, change plans and stay safe. It is okay to delay and ask people for help.











Getting started: From Flaxton walkers' camp in Kondalilla NP, head northwest as you move away from the campsite toilet. Slightly veer right, then turn left at the 3-way intersection to join the Sunshine Coast Hinterland Great Walk track. Follow the said track as it meanders north and starts heading towards Baxter Falls to continue along Flaxton to Ubajee Track.



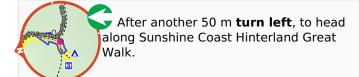
Flaxton Walkers Camp **Start** (a walking track).

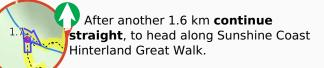


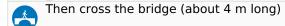
There is a toilet (about 15 m back from the start).

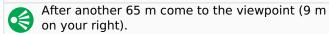


Find the Flaxton Walkers Camp at the start.

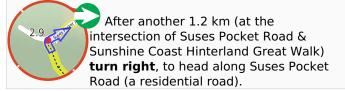






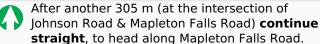


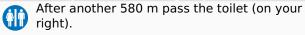




After another 390 m (at the intersection of Obi Obi Road & Suses Pocket Road) **turn left**, to head along Obi Obi Road (a highway|tertiary).

After another 670 m (at the intersection of Mapleton Falls Road & Obi Obi Road) **continue straight**, to head along Mapleton Falls Road (a vehicle track).



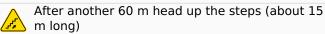


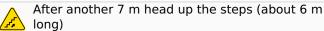


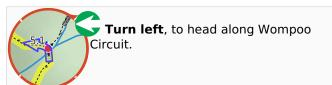
After another 15 m come to the "Mapleton Falls Lookout" (45 m on your left).



After another 125 m pass the "Mapleton Falls" (75 m on your left).







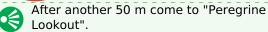


Then pass a seat (on your right).

Start of an optional side trip: This little side trip will take you to the Peregrine Lookout, where there's a cosy seat with a backrest for you to better enjoy the picturesque the view.



To start this optional side trip turn left here. **Start**.





A seat.



Continue another 0 m to find Peregrine Lookout at the end.



Turn around and retrace your steps back the 50 m to the main route.



Back at the main route veer right and follow on from the 5.2 km waypoint.

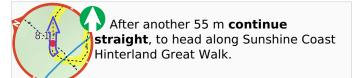


After another 160 m **turn right**, to head along Wompoo Circuit.

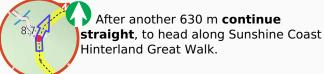


After another 600 m pass a seat (7 m on your left).

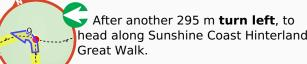




After another 470 m (at the intersection of Delicia Road & Daymar Road) turn right, to head along Delicia Road (a vehicle track).



After another 10 m (at the intersection of Delicia Road & Sunshine Coast Hinterland Great Walk) turn sharp left, to head along Sunshine Coast Hinterland Great Walk (a walking track).



After another 570 m pass the car park (20 m on vour right).

Walk.

Turn sharp left, to head along Sunshine Coast Hinterland Great Walk.

After another 115 m (at the intersection of Sunshine Coast Hinterland Great Walk & Track 3) continue straight, to head along

After another 7 m continue straight, to head along Sunshine Coast Hinterland Great Walk.

> After another 1.1 km continue 10.6 straight, to head along Sunshine Coast Hinterland Great Walk.

After another 25 m (at the intersection of Sunshine Coast Hinterland Great Walk & Linda Garrett Circuit) continue straight, to head along Sunshine Coast Hinterland Great Walk.

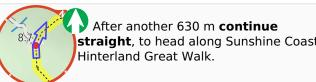
> After another 420 m (at the intersection of Sunshine Coast right, to head along Sunshine Coast

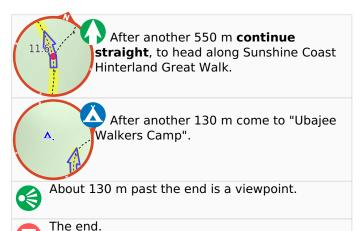
After another 90 m pass a seat (25 m on your right).

After another 215 m pass a seat (50 m on your right).

At the intersection of Linda Garrett Circuit & Sunshine Coast Hinterland Great Walk continue **straight**, to head along Sunshine Coast Hinterland Great Walk.

After another 930 m continue straight, to head along Sunshine Coast Hinterland Great Walk.





head along Sunshine Coast Hinterland

After another 360 m continue straight, to head along Sunshine Coast Hinterland Great

Sunshine Coast Hinterland Great Walk.

Hinterland Great Walk & Track 3) **veer** Hinterland Great Walk.