

Gibberagong Track (Darug Country)

2 h 15 min to 2 h 30 min









Starting in suburban Wahroonga, this well-maintained track follows Cockle Creek down to Bobbin Head in the Ku-ring-gai Chase National Park. There are a number of great waterviews, and two short side trips to add to this venture. The lower section the walk follows a boardwalk, getting up close to the mangrove wildlife. The walk ends at the popular Bobbin Head picnic area and kiosk, giving you the chance to relax and reflect on the journey. Let us begin by acknowledging the Darug people, Traditional Custodians of the land on which we travel today, and pay our respects to their Elders past and present.



Class 4 of 6 Rough track, where fallen trees and other obstacles are likely	
Quality of track	Formed track, with some branches and other obstacles (3/6)
Gradient	Very steep (4/6)
Signage	Directional signs along the way (3/6)
Infrastructure	Limited facilities, not all cliffs are fenced (3/6)
Experience Required	Some bushwalking experience recommended (3/6)
Weather	Storms may impact on navigation and safety (3/6)

Getting to the start: From Junction Road, Wahroonga.

• Turn on to Grosvenor Street then drive for 1.6 km

Before you start any journey ensure you;

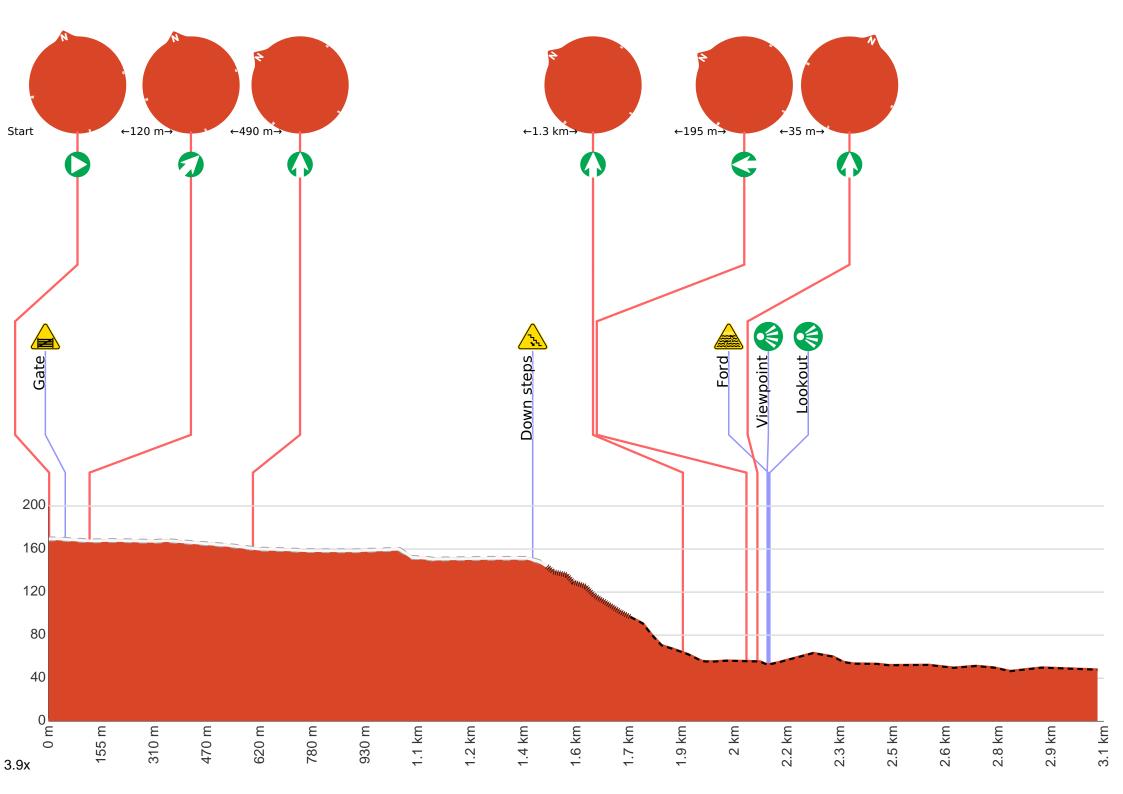
- Tell someone you trust where you are going and what to do if you are late returning
- Have adequate equipment, supplies, skills & knowledge to undertake this journey safely
- Consider weather forecasts, park/track closures & fire dangers
- Can respond to emergencies & call for help at any point
- Are healthy and fit enough for this journey

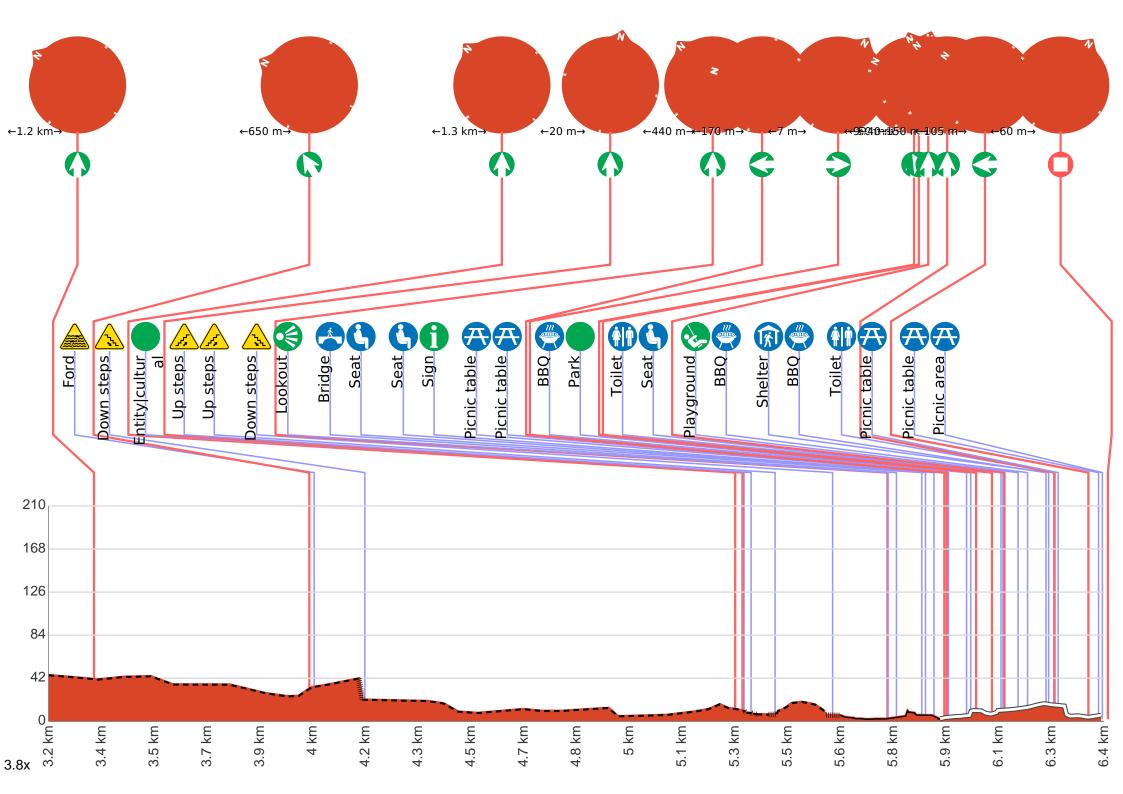
If not, change plans and stay safe. It is okay to delay and ask people for help.





0 0.5 1. 2 km





Getting started: From the very end of Grosvenor Rd (Wahroonga), this walk follows the management trail gently downhill around the locked green metal gate and past the 'No through road' sign. The trail leads through a dip among a scribly gum forest for just over 100m to an intersection with a track (on your left)marked with a 'Ku-ring-gai Chase National Park - Gibberagon Trail sign.

At the intersection of Gibberagong Track & Grosvenor Street **Start** heading along *Gibberagong Track* (a vehicle track).



After 50 m head through/around the gate.

After another 75 m (from the Gibberagong Track) **veer right**, to head along Gibberagong Track.



After another 225 m (from the Gibberagong Track) **continue straight**, to head along Gibberagong Track.

After another 270 m (at the intersection of Gibberagong Track & Cliff Connection) **continue straight**, to head along Gibberagong Track.



After another 850 m head down the earthen steps (about 245 m long)

After another 210 m (at the intersection of Gibberagong Track & Lover's Jump Creek) **continue straight**, to head along Gibberagong Track.

After another 195 m (from the Gibberagong Track) **turn left**, to head along Gibberagong Track.



After another 65 m cross the ford.

From the Gibberagong Track continue straight, to head along Gibberagong Track.



After another 30 m come to the viewpoint (on your left).



After another 8 m find the "Gibberagong waterhole" (on your left).



Gibberagong waterhole is an informal name for a wide section of Cockle Creek that run for over 150m north of the confluence with Lovers Jump creek. This secluded and shady spot is a great place to sit and enjoy the waterholes, cascading water and the view to the sandy banks on the other side. If you sit quietly enough you may see lyrebirds scratching through the bush by the creek.



After another 1.3 km cross the ford.

From the Gibberagong Track continue straight, to head along Gibberagong Track.



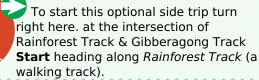
After another 670 m cross the ford,

From the Gibberagong Track **veer left**, to head along Gibberagong Track.



After another 170 m head down the 9 earthen steps (about 10 m long)

Start of an optional side trip: An optional side trip to Bobbin Head Rainforest.



After another 205 m come to "Bobbin Head Rainforest".



A well-protected piece of rainforest is found just a short walk from the popular Bobbin Head picnic area in Ku-Ring-Gai Chase National Park. The rainforest is distinct when compared to much of the dry eucalypt forests that dominate the area. The rainforest is beside a small creek, just below Bobbin Head Road, and is a safe haven for many birds that frequent the area. Turn around and retrace your steps back the 205 m to the main route.



Back at the main route turn right and follow on from the 5.3 km waypoint.

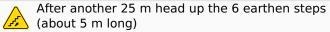
After another 1.1 km (at the intersection of Gibberagong Track & Rainforest Track) **continue straight**, to head along Gibberagong Track.

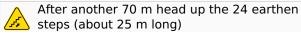
After another 25 m find the "Aboriginal Axe Grindings" (6 m on your right).



This protected site clearly shows 23 oval-shaped grooves that were worn by Indigenous Australian people, making axe heads from hard rock. Using a blank axe head, the Aboriginal people would use this rock platform, with water from the nearby creek, to sharpen the stone into a useful tool. The rubbing ground the axe head to a sharp edge and left behind these tell-tale signs.

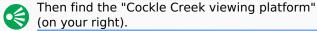






After another 150 m head down the stone steps (about 45 m long)

After another 120 m (from the Gibberagong Track) **continue straight**, to head along Gibberagong Track.





Part way along the timber Bobbin Head boardwalk is a partially fenced timber viewing platform. There is a beautiful view over Cockle Creek and a 'Teeming with life' information sign to enjoy. The platform area is 7.3m deep and 3.9m wide.

After another 25 m cross the bridge (about 50 m long)

After another 30 m pass a seat (on your left)., has a backrest.

After another 10 m find the "Seat" (on your right).



A timber slat bench seat, 43cm high, 30cm deep and 1.6m wide with a 41cm high backrest. The seat is on concrete beside the track.

After another 25 m pass the sign (on your left).

After another 45 m find the "Picnic Table" (8 m on your left).



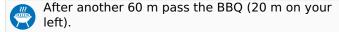
A timber slat picnic table and bench seat. The table is 74cm high, 74cm deep and 2.9m wide. The seats are 40cm high, 23cm deep and 1.8m wide (no backrest). The table is centered on a 3.5x4.5m concrete slab.

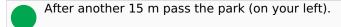


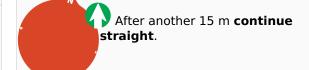
A series of 3 timber slat picnic tables and bench seats. The tables are 74cm high, 74cm deep and 2.9m wide. The seats are 40cm high, 23cm deep and 1.8m wide (no backrest). The tables are centred on 3.5x4.5m concrete slabs. Access over grass.

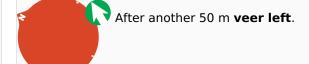


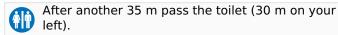








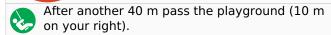


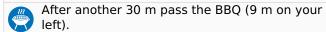


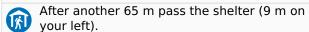


Then pass a seat (50 m on your right).

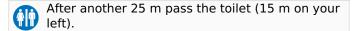
After another 10 m continue straight.













After another 10 m pass the picnic table (15 m on your left).

After another 90 m (from the Ku-Ring-Gai Chase Road) **turn left**, to head along Ku-Ring-Gai Chase Road (a road).

After another 30 m pass the picnic table (15 m on your right).



After another 10 m find the "Bobbin Head" (20 m on your left).



Bobbin Head is a historic recreation area which is still popular today, suiting the needs of many people. At the center of the Bobbin Head area is the old 'Bobbin Inn', built in the 1930s - it is now the park information center and cafe. The area is popular with picnickers, boaters, walkers, canoeists, family groups and people who like to fish. Bobbin Head is roughly divided into three sections (north, south and east). Southern Bobbin Head is a popular picnic area for families and large groups. The area is surrounded by a car park and dotted with picnic tables, electric BBQs, shelters and a large playground. There are toilets nearby, and 'The Station' is a sheltered accessible area with BBQ and tables that can be booked NPWS. The northern Bobbin Head (Orchard Park) area is a more formal picnic area. There is a large picnic shelter, surrounded by 14 smaller octagonal shelters, each of these divided into 4 walled-off compartments, ideal for small groups. The eastern side of Bobbin Head is dominated by the Empire Marina and a public wharf. The marina is home to a nice restaurant and public toilets. About 20 m past the end is a picnic table.



About 25 m past the end is "National Parks Information Centre".

Mo-Su 10:00-16:00



About 30 m past the end is "Bobbin Inn Cafe".



At the centre of Bobbin Head picnic area, in the old 'Bobbin Inn' building, is a cafe offering inside and outdoor dining, and a range of foods and drinks. Food includes fish and chips, wraps, focaccia, sandwiches and snack foods. Tea, coffee and cold drinks are also on offer. Opening hours are 9 - 4pm Mon to Fri (closed Tuesdays) & 9 - 5pm weekends. For more information, phone the cafe on 9457 7170. The NPWS Bobbin Head Information Centre is open 7 days a week (closed Christmas Day) 10 - 4pm (closed 12 - 12:30pm lunch). Ramp access available on the southwestern corner of the building. Ramp access to the information centre through the cafe.



About 30 m past the end is a car park.

Continue another 0 m to find from the Ku-Ring-Gai Chase Road at the end.