

10 min to 15 min







Barmouth Beach is a historically significant beach that is nestled on the southern mouth of the Pambula River, opposite Pambula Beach. The beach is a great place for a relaxing swim. From the beach you can see across to Pambula Beach and as far as Merimbula. There is plenty of parking above the beach and the track down to it is well signposted. Let us begin by acknowledging the Yuin people, Traditional Custodians of the land on which we travel today, and pay our respects to their Elders past and present.

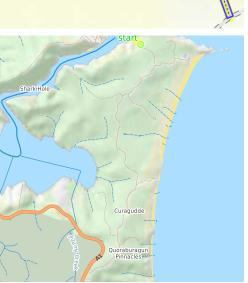


Rough track	, where fallen trees and other obstacles are likely	
-------------	---	--

Quality of track	Formed track, with some branches and other obstacles (3/6)
Gradient	Very steep (4/6)
Signage	Directional signs along the way (3/6)
Infrastructure	Limited facilities, not all cliffs are fenced (3/6)
Experience Required	No experience required (1/6)
Weather	Weather generally has little impact on safety (1/6)

Getting to the start: From Princes Highway, A1

- Turn on to Haycock Road then drive for 6 km
- Turn left onto Barmouth Beach Track and drive for another 650 m



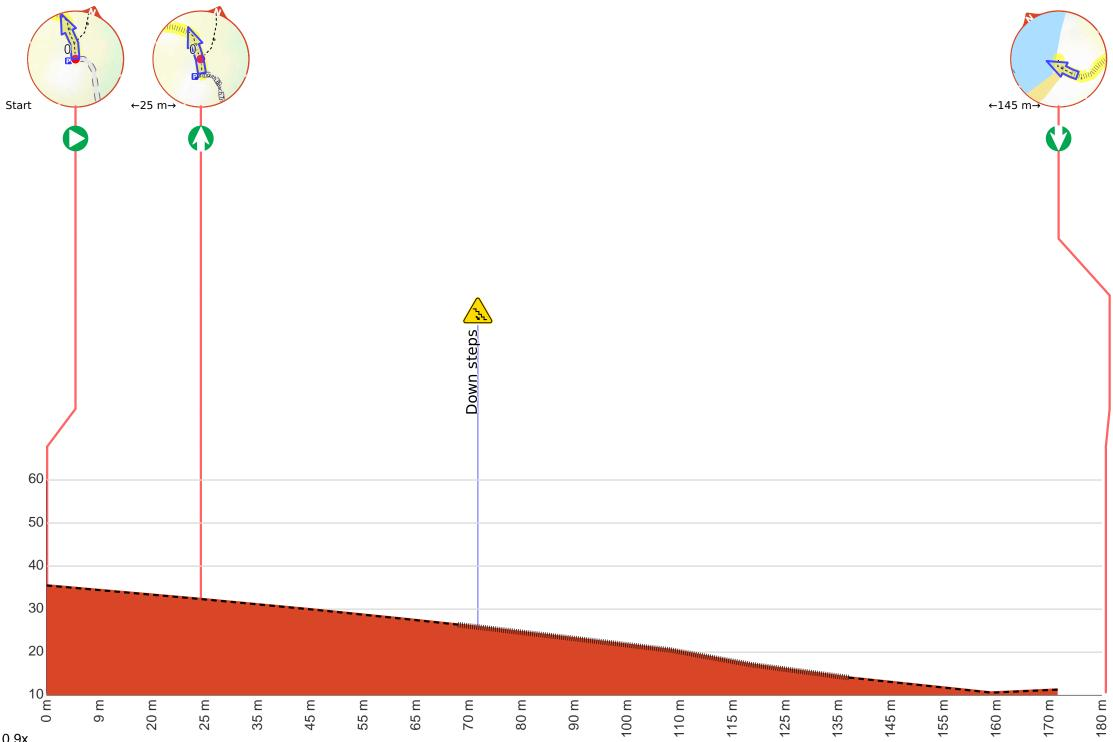
Before you start any journey ensure you;

- Tell someone you trust where you are going and what to do if you are late returning
- Have adequate equipment, supplies, skills & knowledge to undertake this journey safely
- Consider weather forecasts, park/track closures & fire dangers
- Can respond to emergencies & call for help at any point
- Are healthy and fit enough for this journey
- If not, change plans and stay safe. It is okay to delay and ask people for help.

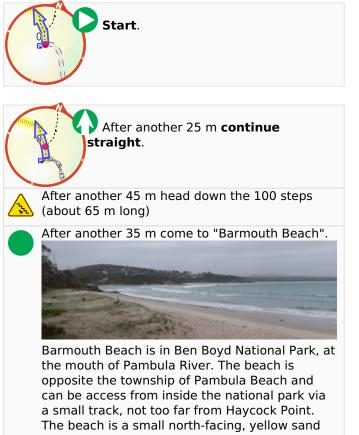


Bushwalking is fun but also can be dangerous. All information here is general and your personal and specific situation needs to be considered. You need to be prepared to cope with all kinds of errors and/or omissions. Neither the authors nor publishers accept responsibility or liability for any inconvenience, loss or injury sustained. © bushwalk.com. The maps and some text in this document are generated using Open Database Licenced data © OpenStreetMap contributors and other sources.





Getting started: From the car park, this walk heads down the hill, following the path made by the cut logs. The track soon comes to a signposted intersection. From the intersection, this walk follows the sign 'Barmouth Beach 150m' down the hill. The walk leads down steps which are in sight of the beach, passing an information sign and coming to the southern end of Barmouth Beach.



opposite the township of Pambula Beach and can be access from inside the national park via a small track, not too far from Haycock Point. The beach is a small north-facing, yellow sand beach with no facilities (no Surf Life Saving patrols). The beach has some bright red rock platforms at either end that are worth exploring. Exploration is a part of Barmouth Beach's history, with George Bass escaping the winds, landing on the beach in 1797. He explored the area and named Barmouth River, today Pambula River.

