

Currawong Falls Circuit Walk

★ 3 h 15 min to 5 h 30 min★ 1 h 30 min to 2 h 45 min







Starting near the Distillery Creek Picnic Area on Bambra Road, Aireys Inlet, this walk takes you on a 11.5 km circuit via the Currawong Falls Track. This invigorating walk takes in great views of the ocean, surrounding countryside and Currawong Falls, before returning via a small fern gully and a melaluca swamp rich in birdlife. The track is clearly marked, and has several long fairly steep stretches. Be careful of mountain bikes speeding by, as parts of the track are shared with cyclists. The falls are often dry, and are best viewed during or after heavy rain. Let us begin by acknowledging the Traditional Custodians of the land on which we travel today, and pay our respects to their Elders past and present.





Class 4 of 6 Rough track, where fallen trees and other obstacles are likely	
Quality of track	Formed track, with some branches and other obstacles (3/6)
Gradient	Very steep (4/6)
Signage	Directional signs along the way (3/6)
Infrastructure	Limited facilities, not all cliffs are fenced (3/6)
Experience Required	Some bushwalking experience recommended (3/6)
Weather	Storms may impact on navigation and safety (3/6)



Getting to the start: From Settlement Road, A10

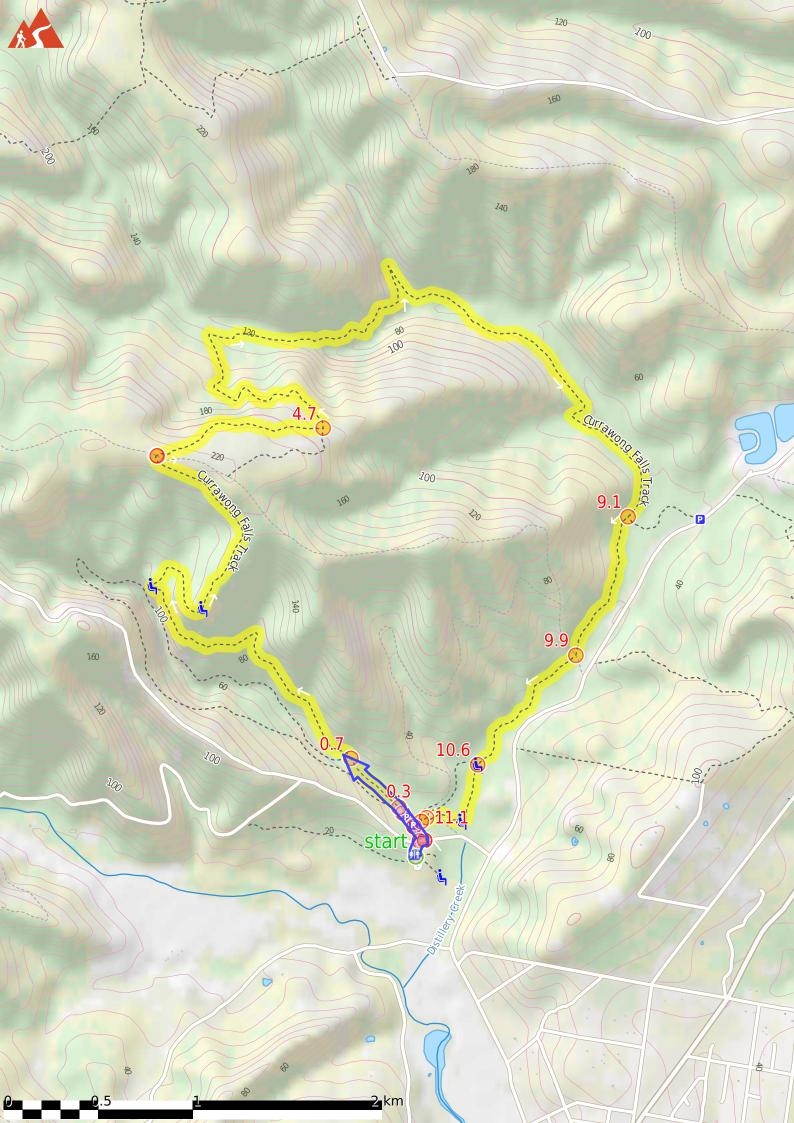
- Turn on to Princes Freeway Onramp then drive for 1.5 km
- Keep left onto Anglesea Road Offramp, C134 and drive for another 550 m
- At roundabout, take exit 2 onto Anglesea Road, C134 and drive for another 2.9 km
- At roundabout, take exit 2 onto Anglesea Road, C134 and drive for another 7.6 km
- At roundabout, take exit 2 onto Anglesea Road, C134 and drive for another 3.8 km
- $\bullet\,$ At roundabout, take exit 1 onto Great Ocean Road, B100 and drive for another 50 m
- Make a U-turn onto Great Ocean Road, B100 and drive for another 55 m
- At roundabout, take exit 1 onto Great Ocean Road, B100 and drive for another 7.7 km
- At roundabout, take exit 1 onto Great Ocean Road, B100 and drive for another 3.7 km
- At roundabout, take exit 2 onto Great Ocean Road, B100 and drive for another 9.4 km
- Turn right onto Boundary Road and drive for another 1 km
- Continue onto Boundary Road and drive for another 450 m
- Turn sharp right onto Bambra Road and drive for another 570 m
- Turn left onto Bambra Road and drive for another 400 m
- Turn left and drive for another 80 m
- Turn left and drive for another 0 m

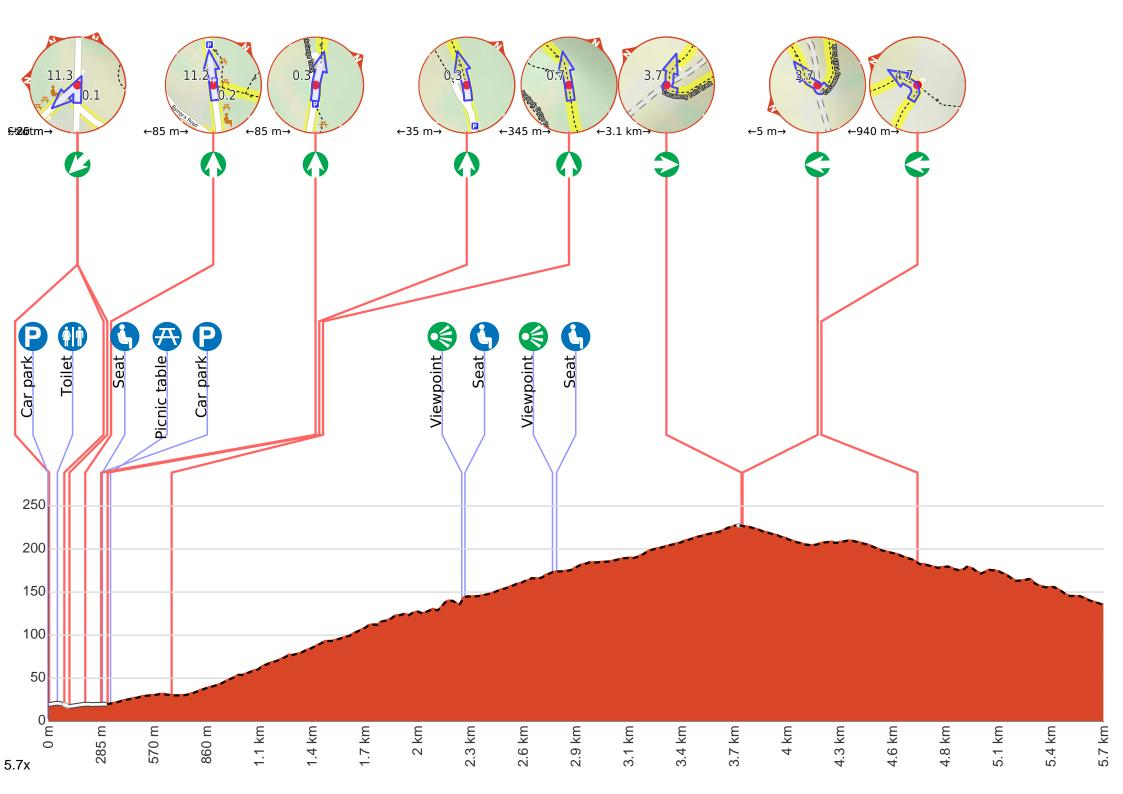
Before you start any journey ensure you;

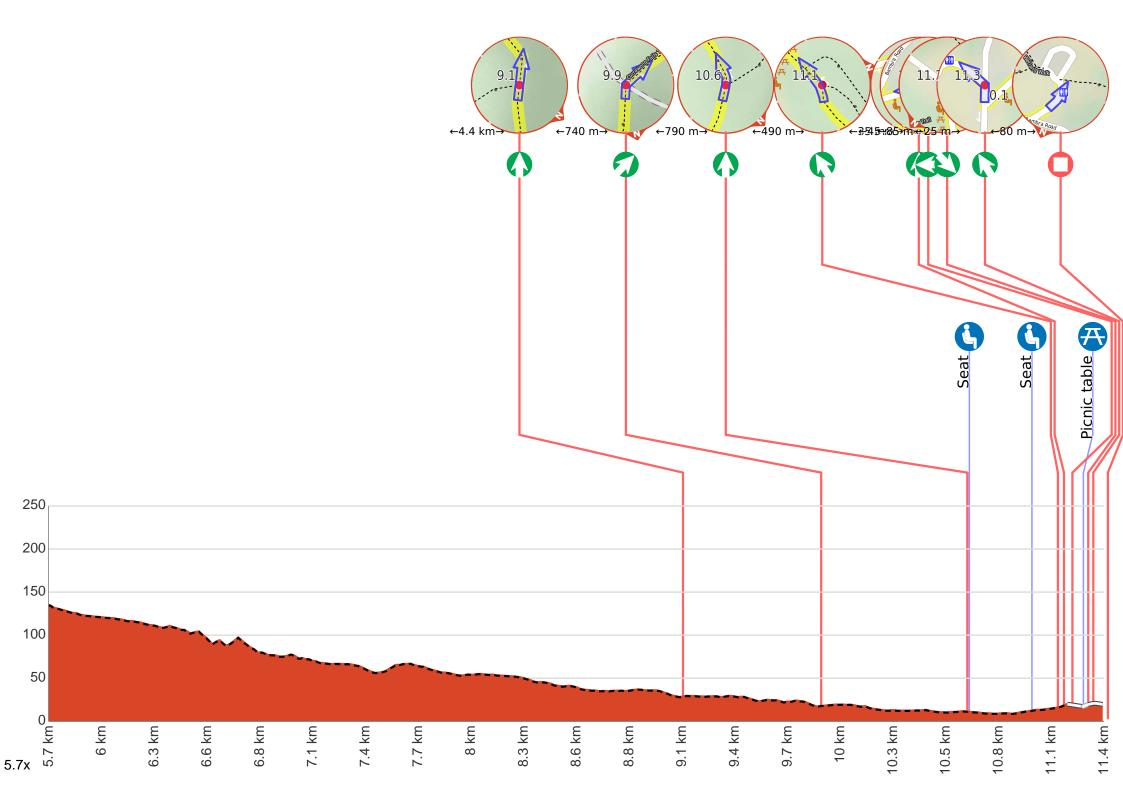
- Tell someone you trust where you are going and what to do if you are late returning
- Have adequate equipment, supplies, skills & knowledge to undertake this journey safely
- Consider weather forecasts, park/track closures & fire dangers
- Can respond to emergencies & call for help at any point
- · Are healthy and fit enough for this journey

If not, change plans and stay safe. It is okay to delay and ask people for help.



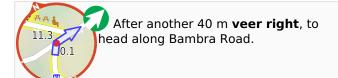


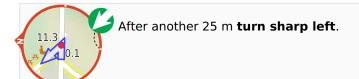






- There is a car park (about 10 m back from the
- After 50 m pass the toilet (on your left).

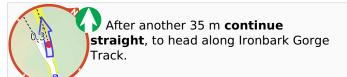




After another 85 m continue straight.

- After another 90 m pass a seat (20 m on your
 - After another 45 m pass the picnic table (20 m on your right).
- Continue straight.
- After another 25 m pass the car park (on your riaht).

After another 3 m continue straight.



After another 345 m (at the intersection of Ironbark Gorge Track & Currawong Falls Track) continue straight, to head along Currawong Falls Track.

- After another 1.6 km come to the viewpoint.
- After another 15 m pass a seat (on your left).
- After another 470 m come to the viewpoint.
- After another 20 m pass a seat (on your right).

After another 1000 m (at the intersection of Loves Track & Currawong Falls Track) turn right, to head along Loves Track (a vehicle track).

After another 5 m (at the intersection) of Loves Track & Currawong Falls Track) turn left, to head along Currawong Falls Track (a walking track).

After another 940 m turn left, to head along Currawong Falls Track.

After another 1.7 km come to the "Currawong Falls Lookout" (10 m on your right).



After another 1.8 km come to the "Melaleuca Swamp" (20 m on your left).

After another 1 km (at the intersection of Currawong Falls Track & Currawong Falls Walking Track) continue straight, to head along Currawong Falls Track.

After another 740 m (at the intersection of Currawong Falls Track & Loves Track) veer right, to head along Currawong Falls Track.

After another 790 m (at the intersection of Currawong Falls Track & Distillery Creek Nature Trail) continue straight, to head along Currawong Falls Track.

- After another 10 m pass a seat (on your left).
- After another 335 m pass a seat (on your left).

After another 140 m (at the intersection of Distillery Creek Nature Trail & Currawong Falls Track) veer left, to head along Currawong Falls Track.

After another 35 m continue straight, to head along Currawong Falls Track.

After another 105 m pass the picnic table (10 m on your right).



Turn left.



After another 85 m **turn sharp right**, to head along Bambra Road.



After another 25 m **veer left**.



After another 80 m come to the end.