

20 min to 40 min 20 min to 30 min







This short walk follows a footpath to a large rock platform with some well-preserved Aboriginal engravings. Named after Bulgandry man, an ancestral hero and one of the more detailed engravings at the site, this is clearly a special place. The footpath gently winds through the bush before following a timber platform around the engravings. This walk is accessible for people in wheelchairs but it is important to note the path has deteriorated in some places, making it a bit bouncy. Let us begin by acknowledging the Darkinjung & Guringai people, Traditional Custodians of the land on which we travel today, and pay our respects to their Elders past and present.



Class 1 of 6 Smooth and hardened path	
Quality of track	Smooth and hardened path (1/6)
Gradient	Flat, no steps (1/6)
Signage	Clearly signposted (1/6)
Infrastructure	Generally useful facilities (such as fenced cliffs and seats) (1/6)
Experience Required	No experience required (1/6)
Weather	Weather generally has little impact on safety (1/6)

Naturally Accessible

Slope summary: Mostly gentle undulation with the peak about halfway through the track. **Surface summary:** Smooth & hard surface the whole way, there are a number of unmarked and ungraded drainage ditches on side of path. Car park is unsealed and becomes soggy after rain

Getting to the start: From Woy Woy Road

- Turn on to Woy Woy Road then drive for 2.4 km
- Turn right and drive for another 145 m

Before you start any journey ensure you;

- Tell someone you trust where you are going and what to do if you are late returning
- Have adequate equipment, supplies, skills & knowledge to undertake this journey safely
- Consider weather forecasts, park/track closures & fire dangers

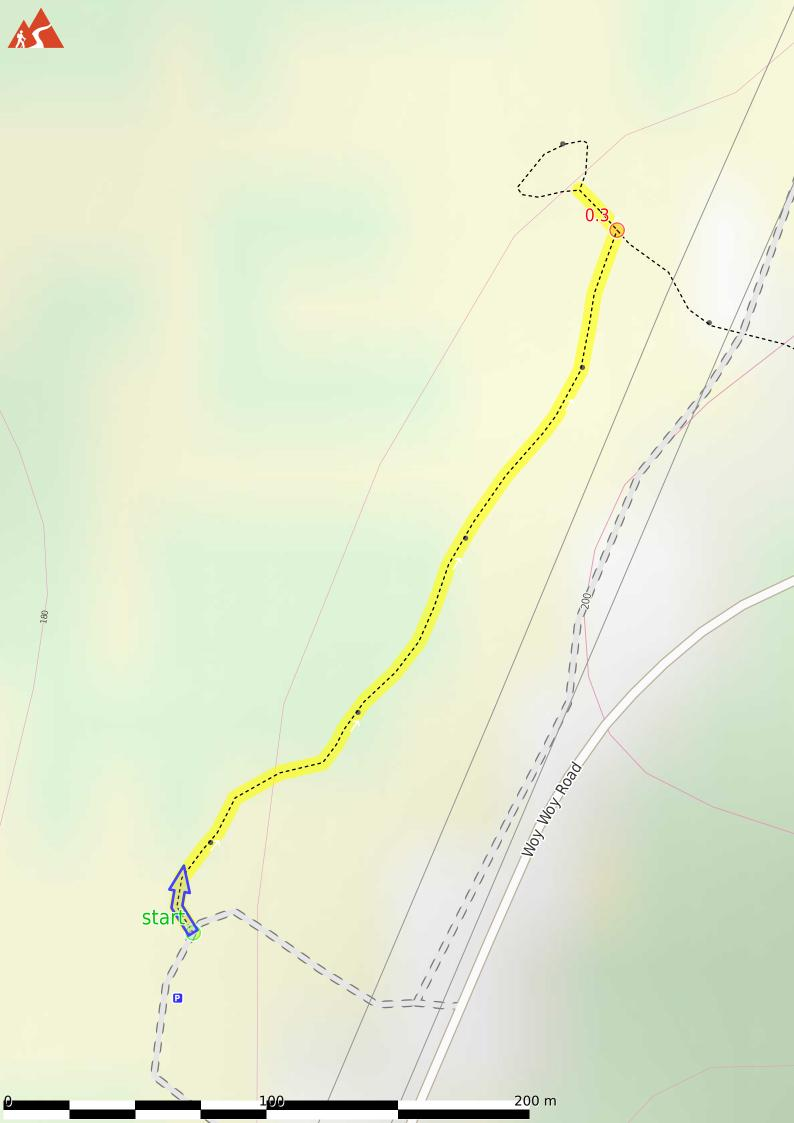
1 NOT POad

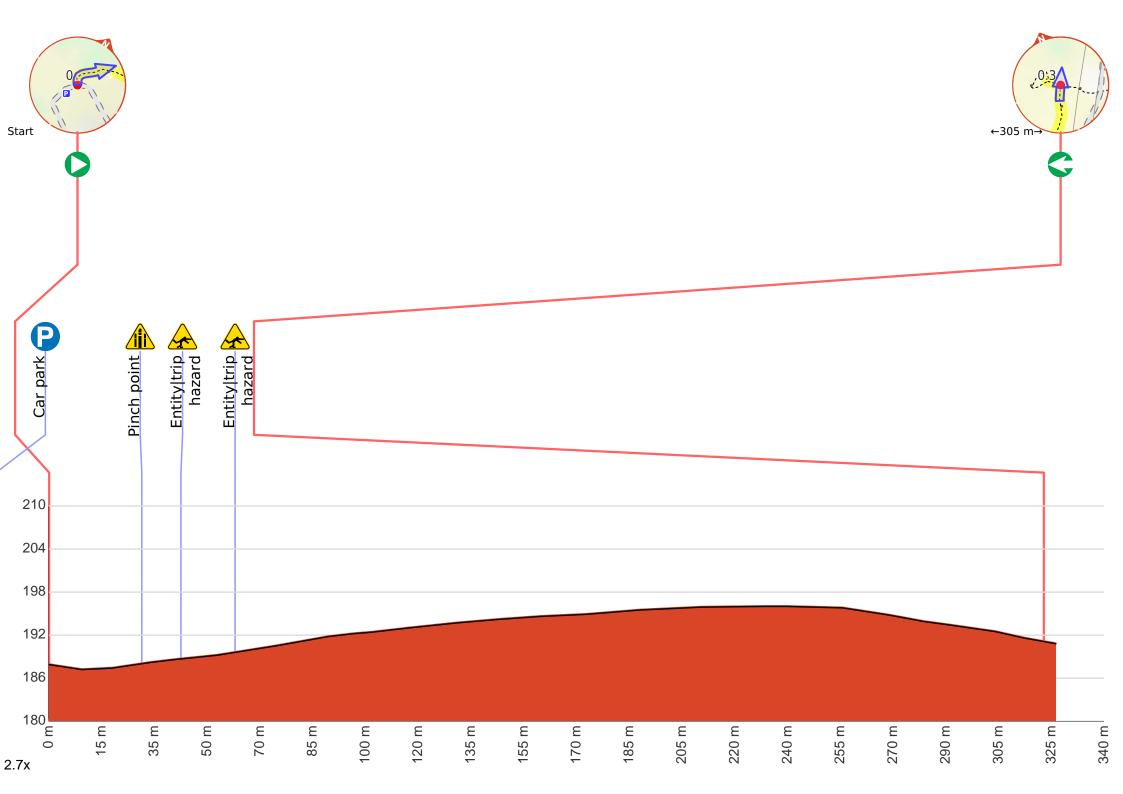
TOM

- Can respond to emergencies & call for help at any point
- Are healthy and fit enough for this journey
- If not, change plans and stay safe. It is okay to delay and ask people for help.

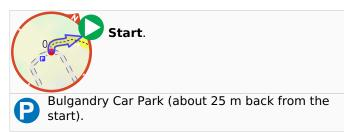


Bushwalking is fun but also can be dangerous. All information here is general and your personal and specific situation needs to be considered. You need to be prepared to cope with all kinds of errors and/or omissions. Neither the authors nor publishers accept responsibility or liability for any inconvenience, loss or injury sustained. © bushwalk.com. The maps and some text in this document are generated using Open Database Licenced data © OpenStreetMap contributors and other sources.





Getting started: From the north-east end of Bulgandry Road car park (signposted 'Bulgandry' on Woy Woy Road), this walk leads through the timber chicane and along the asphalt footpath. After about 20m the path narrows as it leads between two trees. Soon after be aware of a 40cm drop on both sides of the path. This walk continues along the winding footpath through the forest for another 35m where it then heads moderately steeply uphill for about 30m then starts heading gently downhill for the next 20m. The path leads gently uphill again for about 45m to then flatten out, offering beautiful views of the valley. After about 10m past the view this walk comes to a 'Welcome to Bulgandry Aboriginal Site' sign (on the right). This walk soon heads gently uphill for about 30m to then flatten out after 10m. After the next 10m this walk passes signs 'Bulgandry Rock Art Site and Aboriginal Place' and 'Links to the past' (on the right). From here this path leads gently downhill for about 20m to come to the 'Stone as Canvas' sign. After about 15m this walk starts to lead a bit steeper downhill for about 30m to reach the intersection with a track (on the right) marked by the 'Care of the Site' sign (on the left).



After 45 m find the "Pinch Point" (9 m on your right).



Timber guards. Minimum width between the guards is 1.2m (maximum is 1.38m).

After another 10 m come to the "Trip Hazard".




Path narrowing between two trees. The trees are 1.4m apart.

After another 15 m come to the "Trip Hazard".



A trip hazard on the path. Potential fall of the the side with no guards. The path is 1.1m wide and the fall is 40cm on either side of the path.





This site is home to some significant cultural artwork. The engravings have been here for centuries, and hopefully many more years to come. Please take care to stay on the boardwalk to avoid accidentally damage - simply touching the engravings may speed up the weathering process. The engravings are easier to photograph early morning or late afternoon (when the sun is low in the sky) and after rain. Then find the "Bulgandry Site" (on your right).



The Bulgandry Site has a number of very clear engravings. The timber path and signage help visitors discover the artworks. 'Bulgandry' is the name of an ancestral hero believed to be engraved at the rock (see item 10). Following are some of the items marked by NPWS. 1. A fish (plaque now missing) 2. Another fish 3. Eel 4. Dolphin (or large fish) 5. Woman and Kangaroo 6. Speared fish 7. Kangaroo and octopus? 8. Axe Grinding Grooves 9. Canoe? 10. Bulgandry Man

Turn around here and retrace the main route for 325 m to get back to the start.