

## **Mount Larcom**

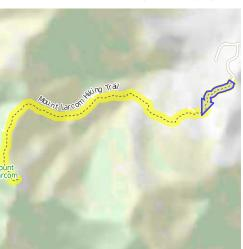








Starting from the car park off Lynn Road, Targinnie, this walk takes you to the summit of Mount Larcom and back via the same-titled hiking trail. You'll be rewarded by unimpeded panoramic views over Queensland as you make it to the summit. You can have a little picnic here whilst enjoying the landscape. There are some solar panels and antennas along with a sturdy metal cross at the top. Take at least 2 litres of water(per person) to avoid dehydration. Also, hiking poles and sturdy shoes may come in handy while dealing with loose rocks. Avoid warmer months as you may experience a heatstroke. You can take your fluffy friends with you, but don't forget to get water for them too. Let us begin by acknowledging the Traditional Custodians of the land on which we travel today, and pay our respects to their Elders past and present.





Class 5 of 6 Rough unclear track	
Quality of track	Formed track, with some branches and other obstacles (3/6)
Gradient	Very steep and difficult rock scrambles (5/6)
Signage	Clearly signposted (2/6)
Infrastructure	Limited facilities, not all cliffs are fenced (3/6)
Experience Required	Moderate level of bushwalking experience recommended (4/6)
Weather	Weather generally has little impact on safety (2/6)



Getting to the start: From Bruce Highway, A1

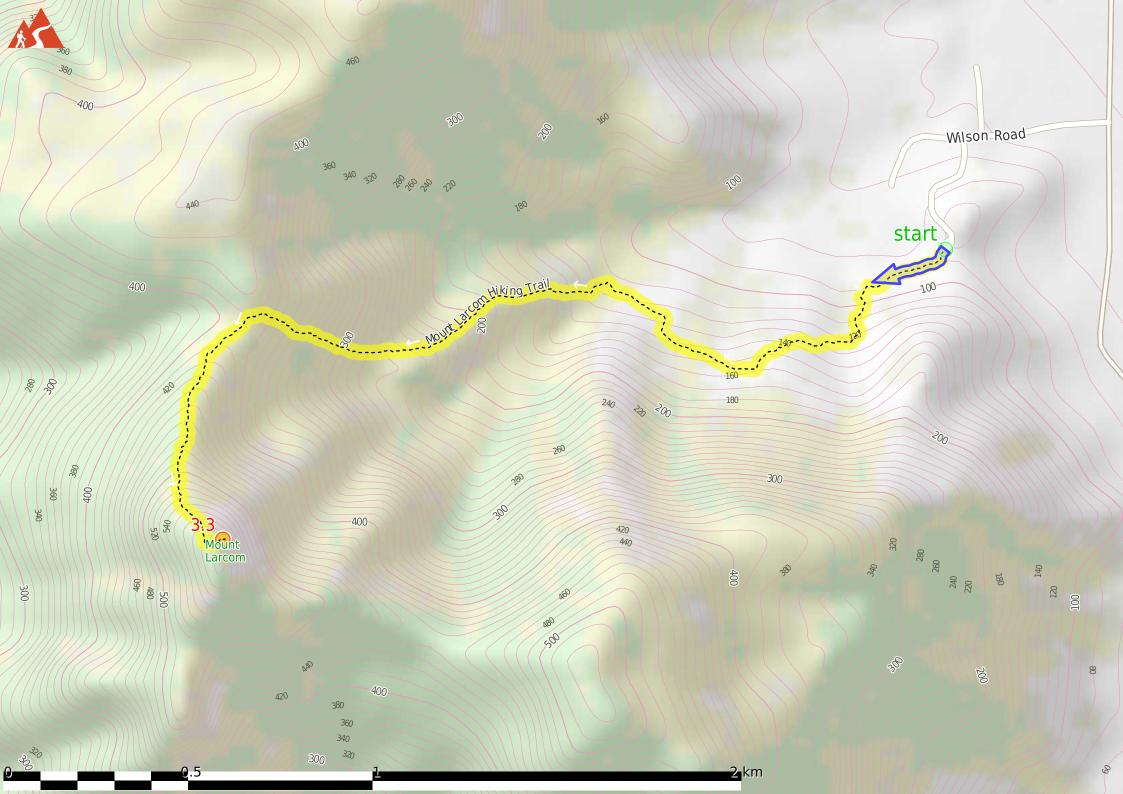
- Turn on to 58 then drive for 85 m
- Turn slight left onto Gladstone Mount Larcom Road, 58 and drive for another 15.7 km
- Turn sharp left onto Targinnie Road and drive for another 5.7 km
- Turn left onto Wilson Road and drive for another 400 m
- Turn left onto Lynn Road and drive for another 420 m

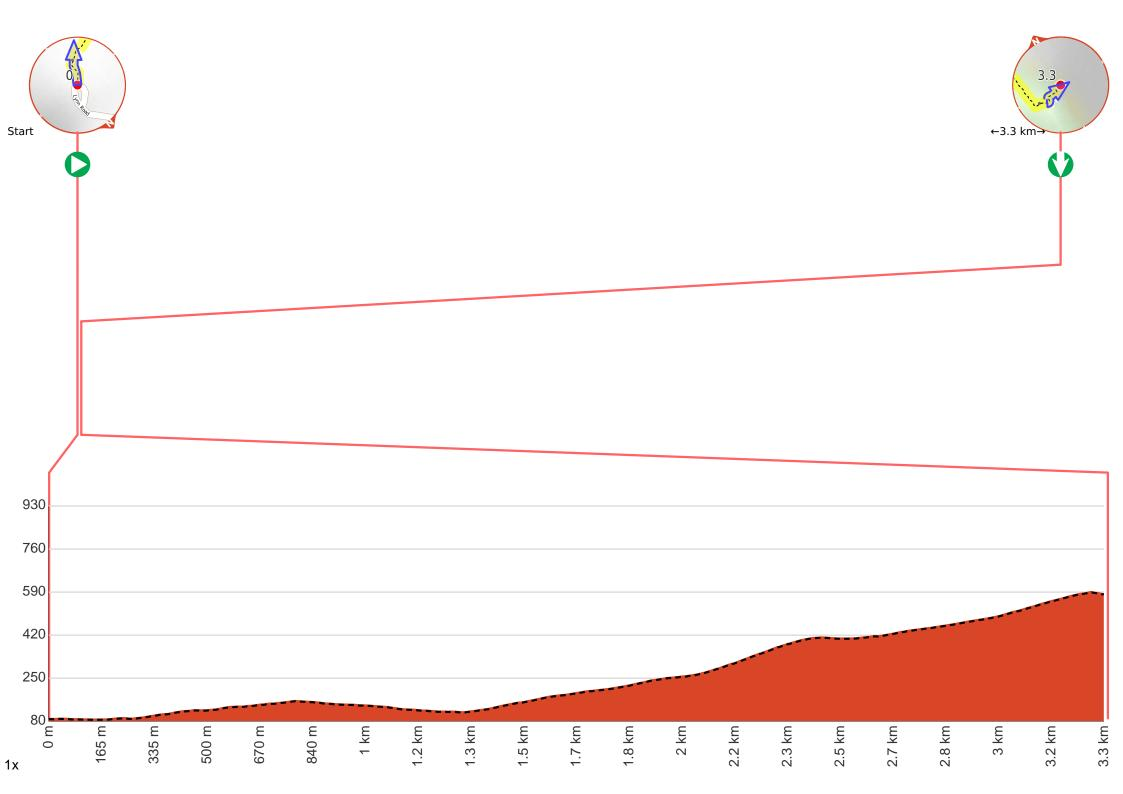
## Before you start any journey ensure you;

- Tell someone you trust where you are going and what to do if you are late returning
- · Have adequate equipment, supplies, skills & knowledge to undertake this journey safely
- Consider weather forecasts, park/track closures & fire dangers
- · Can respond to emergencies & call for help at any point
- · Are healthy and fit enough for this journey

If not, change plans and stay safe. It is okay to delay and ask people for help.







**Getting started:** From the end of the dirt road off Lynn Road, Targinnie, head towards the stile marked with a "DANGER" sign. Head over the stile and join the dirt track(Mount Larcom Hiking Trail). Follow the said track into the woodland to continue the Mount Larcom Track.

At the intersection of Lynn Road & Mount Larcom Hiking Trail **Start** heading along *Mount Larcom Hiking Trail* (a walking track).

Continue another 3.3 km to find the end. Then turn around here and retrace the main route for 3.3 km to get back to the start.



"Mount Larcom".



"Mount Larcom".