

## Burrong Falls Track



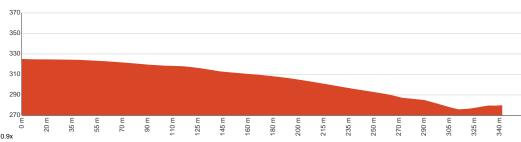




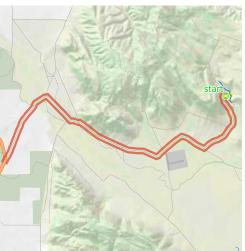


Starting from Burrong Falls Car Park, Zumsteins, this return walk takes you to Burrong Falls and back. Burrong Falls has a multitiered seasonal waterfall system with the sections of water trickling down one over the other. You can enjoy the waterfall, especially after Spring rain, while sitting alongside the paddling pools and refreshing under the freshwater. The path to the waterfall can be steep and rocky in certain sections, so you might want to wear hiking shoes or a suitable pair of sneakers. Additionally, The last 20metres of the walk features a downhill to the falls through a dense bush setting, which can be tricky to pass through. Let us begin by acknowledging the Traditional Custodians of the land on which we travel today, and pay our respects to their Elders past and present.





Class 3 of 6 Formed track, with some branches and other obstacles	
Quality of track	Clear and well formed track or trail (2/6)
Gradient	Short steep hills (3/6)
Signage	Clearly signposted (2/6)
Infrastructure	Limited facilities, not all cliffs are fenced (3/6)
Experience Required	No experience required (2/6)
Weather	Weather generally has little impact on safety (2/6)



Getting to the start: From Henty Highway, A200, Glenisla.

- Turn on to Glenisla Crossing Road then drive for 4.8 km
- Turn right onto Brimpaen Road and drive for another 2 km
- Turn left onto Red Rock Road and drive for another 580 m
- Turn right onto Lodge Road and drive for another 8.5 km
- Turn left onto Rose Creek Road and drive for another 3.2 km
- Keep left onto Rose Creek Road and drive for another 1 km
- Keep right and drive for another 140 m

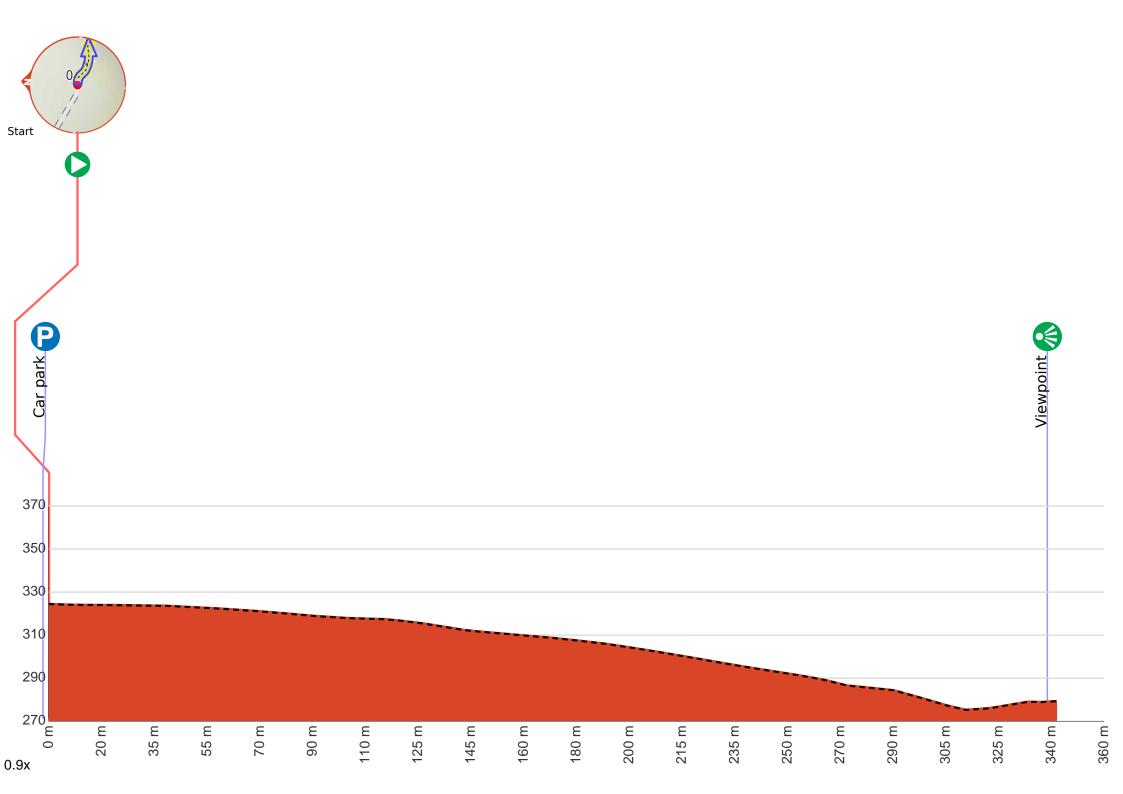
## Before you start any journey ensure you;

- Tell someone you trust where you are going and what to do if you are late returning
- · Have adequate equipment, supplies, skills & knowledge to undertake this journey safely
- Consider weather forecasts, park/track closures & fire dangers
- · Can respond to emergencies & call for help at any point
- · Are healthy and fit enough for this journey

If not, change plans and stay safe. It is okay to delay and ask people for help.









Burrong Falls Carpark.



After 325 m come to the "Burrong Falls" (on your right).



About 20 m past the end is "Burrong Falls".



Turn around here and retrace the main route for 345 m to get back to the start.