

## Booloumba Falls Track



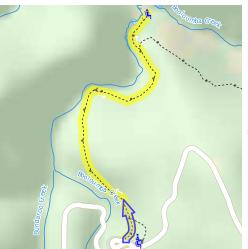
1 h 30 min to 2 h 15 min

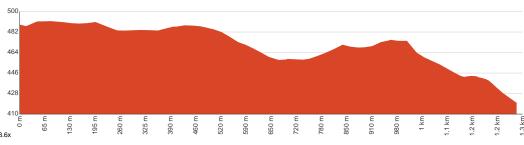






Starting from the Booloumba Falls Carpark, Kenilworth, this walk takes you to the Booloumba Falls and back via the Conondale Range Great Walk track, exploring the lush rainforest along the creek. After you spend some time taking in the views at the lookout, head down the steps and get to the base of the waterfall. Dip in the cool mountain water and enjoy the scenery from another angle. Check out "The Breadknife" as well, a rock formation at the confluence with an interesting shape to it. Always check the water before going in. Keep an eye out for snakes along the track. Let us begin by acknowledging the Traditional Custodians of the land on which we travel today, and pay our respects to their Elders past and present.





Class 3 of 6 Formed track, with some branches and other obstacles	
Quality of track	Clear and well formed track or trail (2/6)
Gradient	Short steep hills (3/6)
Signage	Clearly signposted (2/6)
Infrastructure	Generally useful facilities (such as fenced cliffs and seats) (2/6)
Experience Required	No experience required (2/6)
Weather	Storms may impact on navigation and safety (3/6)



Getting to the start: From Bruce Highway, M1

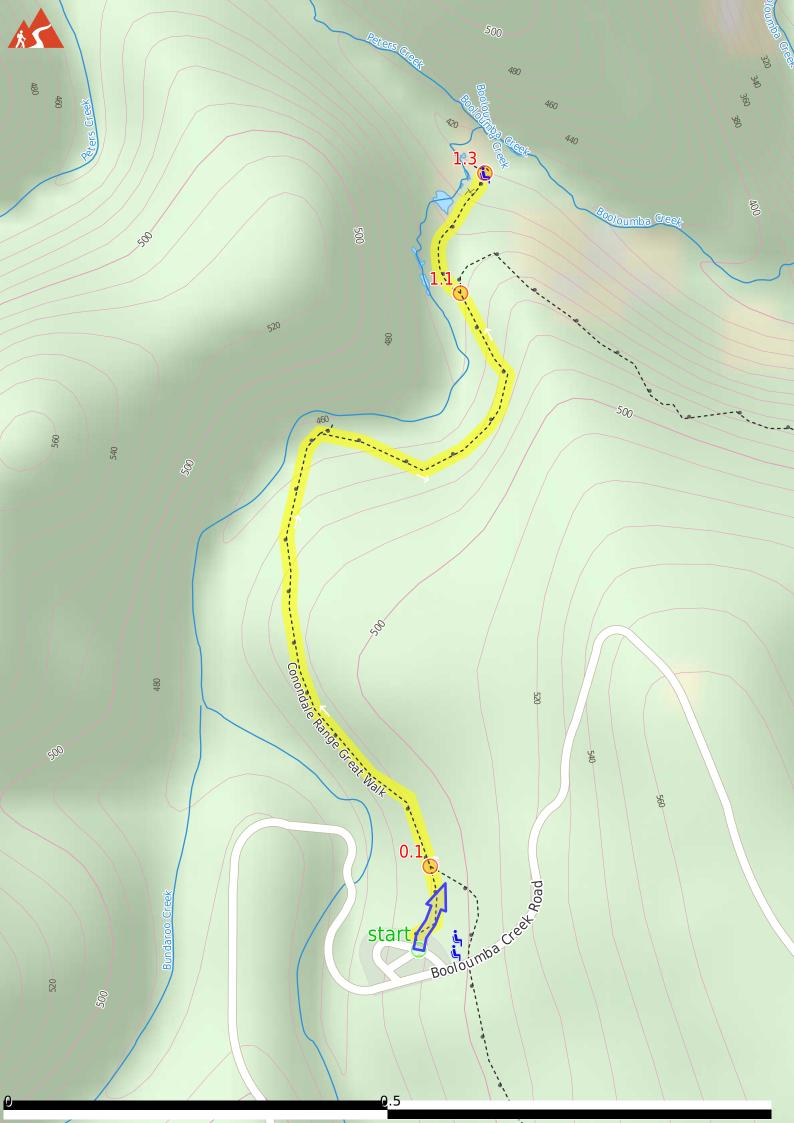
- Turn on to then drive for 460 m
- · Keep left and drive for another 8 km
- Turn right onto Caloundra Street, 23 and drive for another 1.2 km
- Continue onto Landsborough-Maleny Road, 23 and drive for another 760 m
- At roundabout, take exit 2 onto Landsborough-Maleny Road, 23 and drive for another 13.7 km
- At roundabout, take exit 2 onto Bunya Street, 23 and drive for another 33.8 km
- Turn sharp left onto Booloumba Creek Road and drive for another 15.5 km
- Turn right and drive for another 40 m

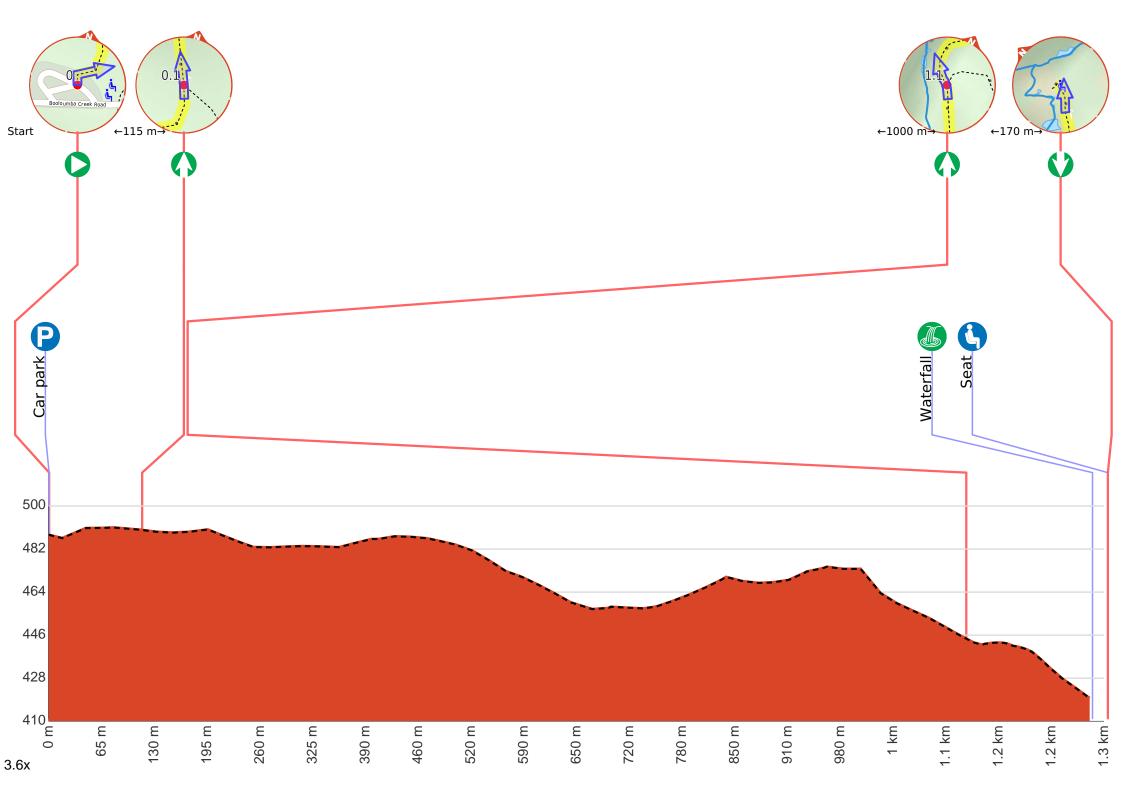
## Before you start any journey ensure you;

- Tell someone you trust where you are going and what to do if you are late returning
- · Have adequate equipment, supplies, skills & knowledge to undertake this journey safely
- Consider weather forecasts, park/track closures & fire dangers
- · Can respond to emergencies & call for help at any point
- · Are healthy and fit enough for this journey

If not, change plans and stay safe. It is okay to delay and ask people for help.







**Getting started:** From the Booloumba Falls Carpark (on Booloumba Creek Road), pass through the bollard and head north along the singular dirt track, following the signage for the waterfall. Keep left at the first intersection to continue along Booloumba Falls Track.



Start.

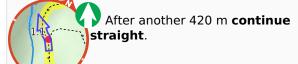


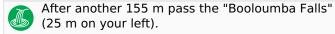
Find the Booloumba Falls Car Park at the start.






After another 580 m **continue straight**, to head along Conondale Range Great Walk. Keep right.









About 85 m past the end is "The Breadknife". A rock formation located at the confluence of Peters and Booloumba creeks.

