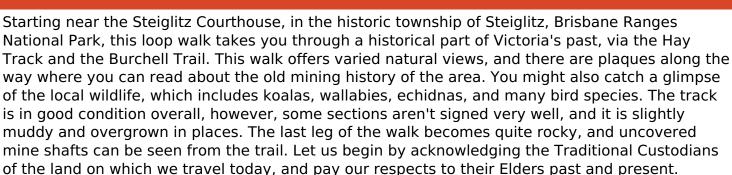
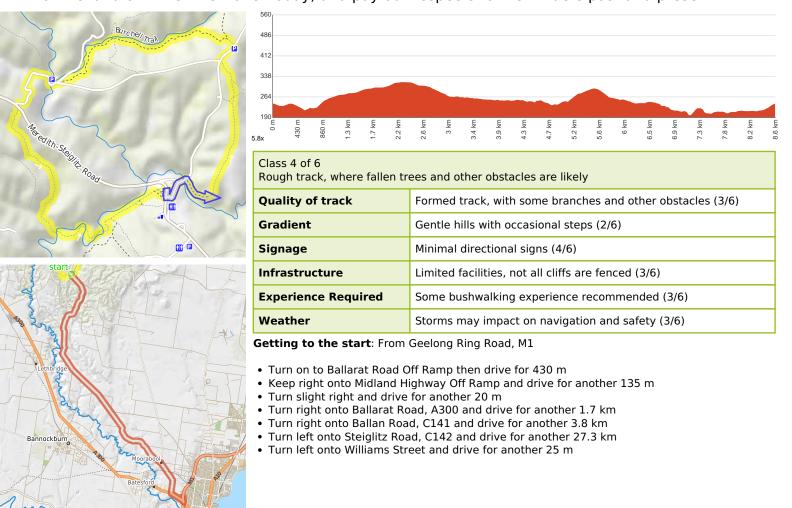
Hay and Burchell Walking Track

2 h 45 min to 4 h



Hard track



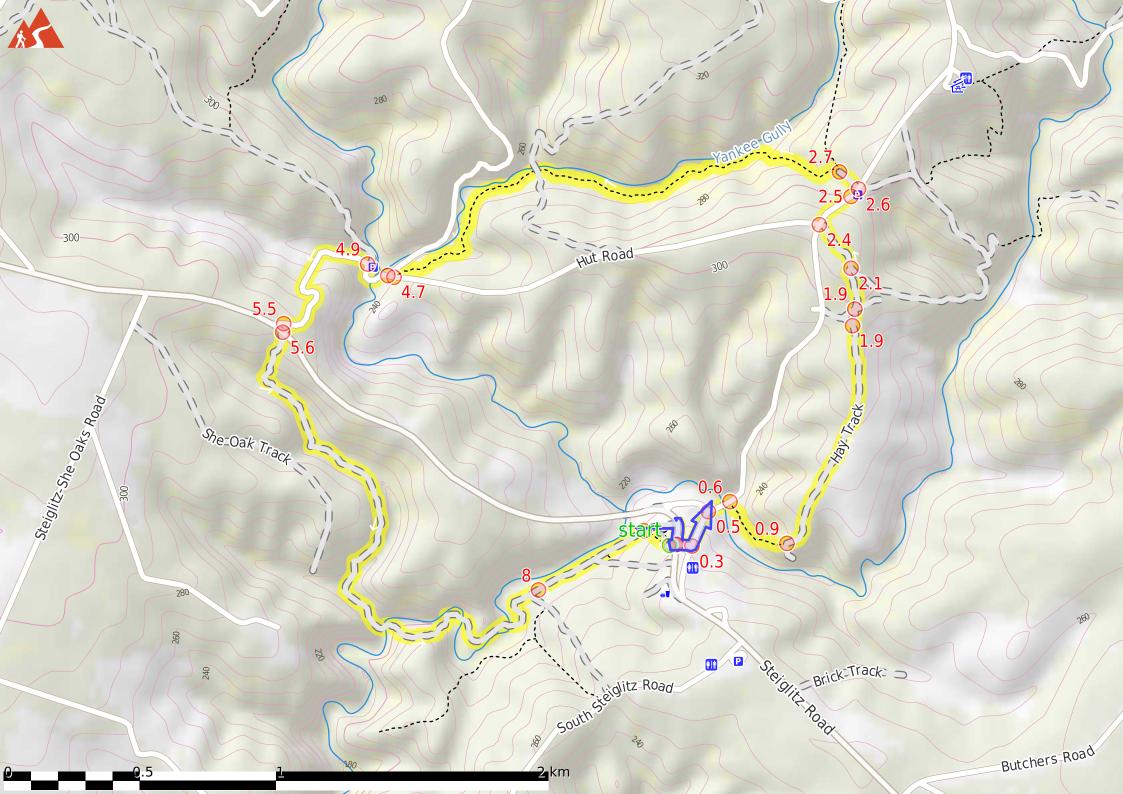


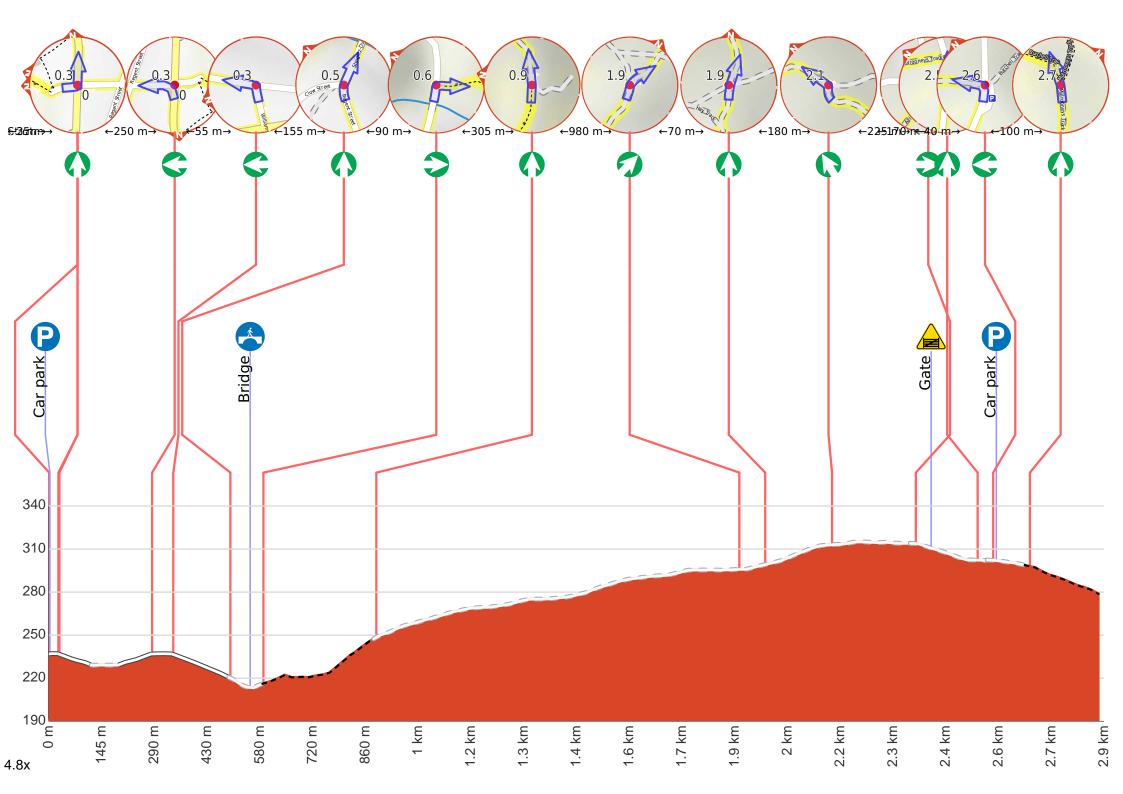
Before you start any journey ensure you;

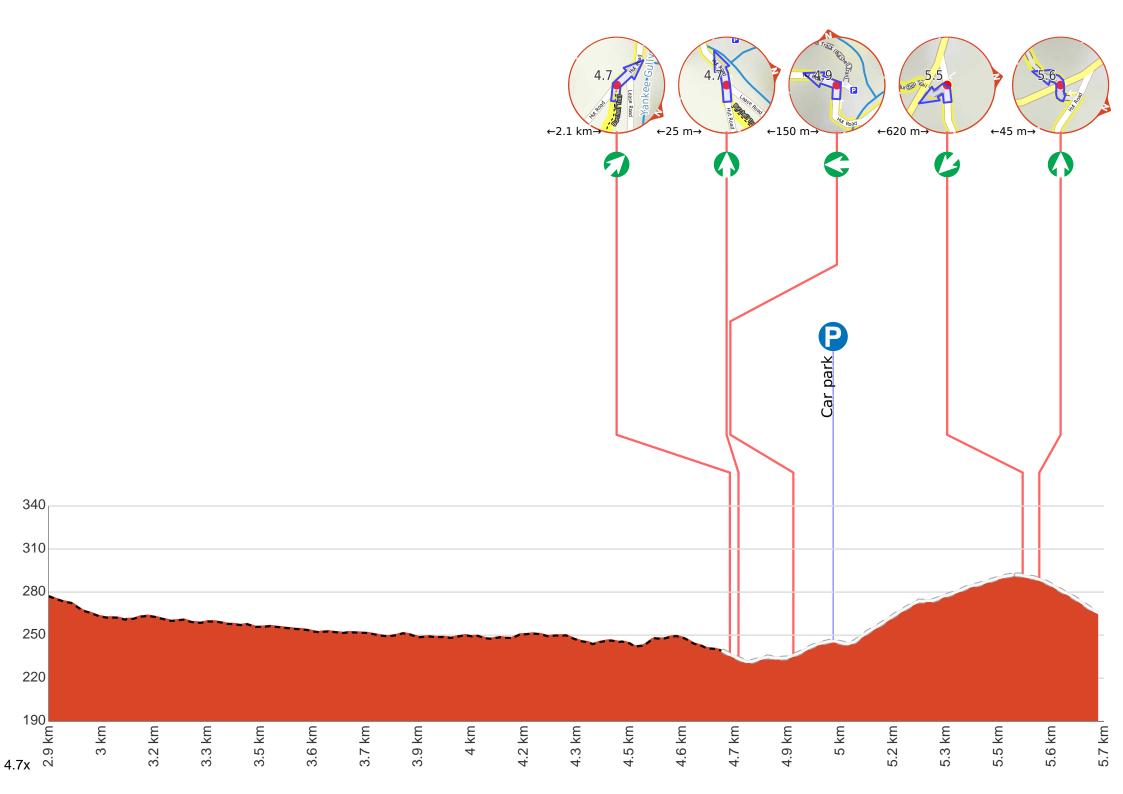
- Tell someone you trust where you are going and what to do if you are late returning
- Have adequate equipment, supplies, skills & knowledge to undertake this journey safely
- \bullet Consider weather forecasts, park/track closures & fire dangers
- Can respond to emergencies & call for help at any point
- Are healthy and fit enough for this journey
- If not, change plans and stay safe. It is okay to delay and ask people for help.

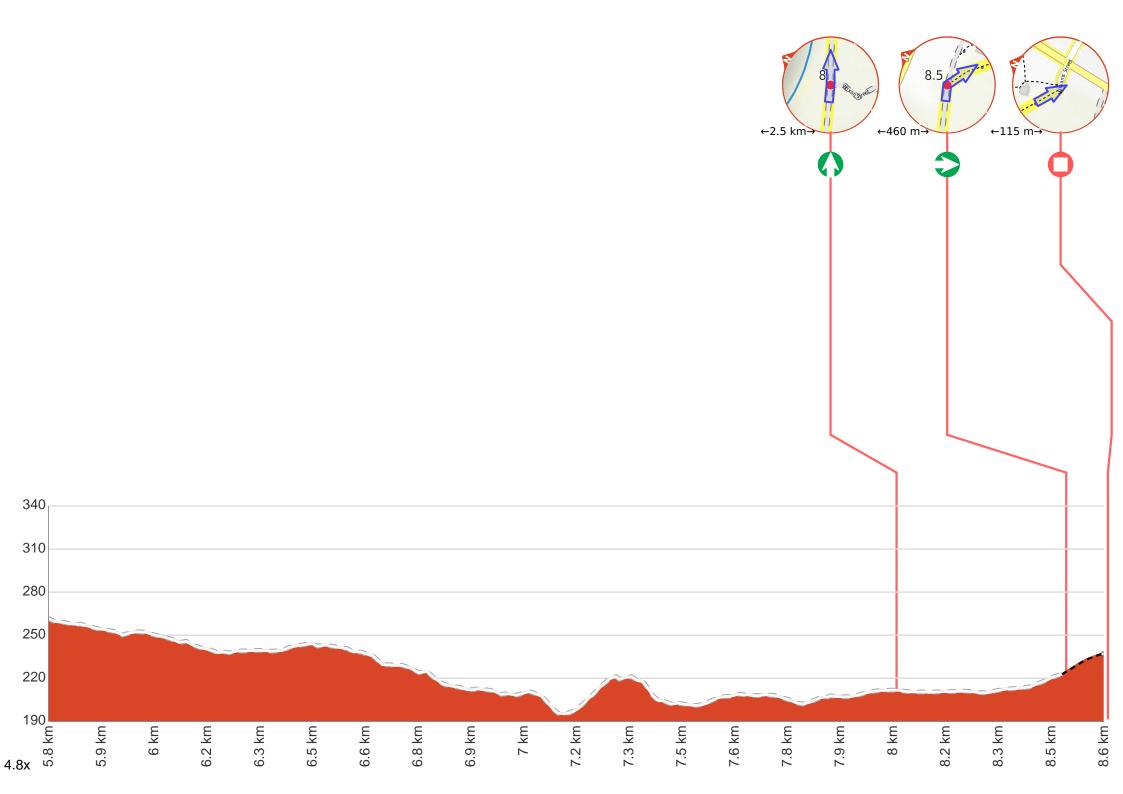


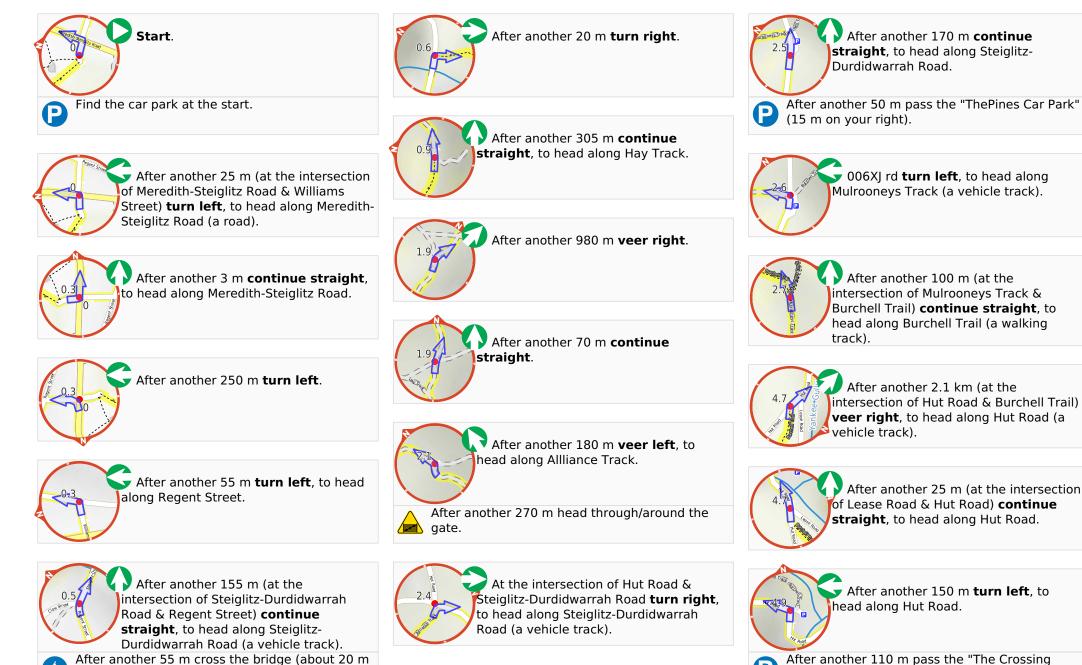
Bushwalking is fun but also can be dangerous. All information here is general and your personal and specific situation needs to be considered. You need to be prepared to cope with all kinds of errors and/or omissions. Neither the authors nor publishers accept responsibility or liability for any inconvenience, loss or injury sustained. © bushwalk.com. The maps and some text in this document are generated using Open Database Licenced data & OpenStreetMap contributors and other sources.











long)

picnic area" (30 m on your right).



After another 510 m (at the Intersection of Hut Road & Burchell Trail) turn sharp left, to head along Burchell Trail (a vehicle track).



After another 45 m (at the intersection of Meredith-Steiglitz Road & Burchell Trail) **continue straight**, to head along Burchell Trail.



43

After another 2.5 km (at the intersection of Wrixon Street & Burchell Trail) **continue straight**, to head along Burchell Trail.

After another 240 m **continue straight**, to head along Burchell Trail.

