

Red Cedar Falls Walking Track (Gumbaynggirr Country)

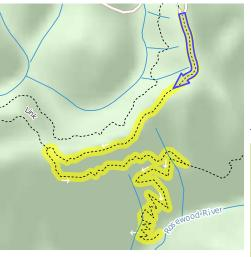








Starting from Never Never picnic area this track first follows Rosewood Creek walking track for 2km to the turn-off. A 1.2 km steep descent then brings you to the largest waterfall in Dorrigo National Park. Let us begin by acknowledging the Gumbaynggirr people, Traditional Custodians of the land on which we travel today, and pay our respects to their Elders past and present.





	Class 5 of 6 Rough unclear track	
	Quality of track	Formed track, with some branches and other obstacles (3/6)
	Gradient	Very steep and difficult rock scrambles (5/6)
	Signage	Clearly signposted (2/6)
	Infrastructure	No facilities provided (5/6)
	Experience Required	Some bushwalking experience recommended (3/6)
	Weather	Forecasted & unexpected severe weather likely to have an impact on your navigation and safety (5/6)



Getting to the start: From Waterfall Way, B78

• Turn on to Dome Road then drive for 11 km

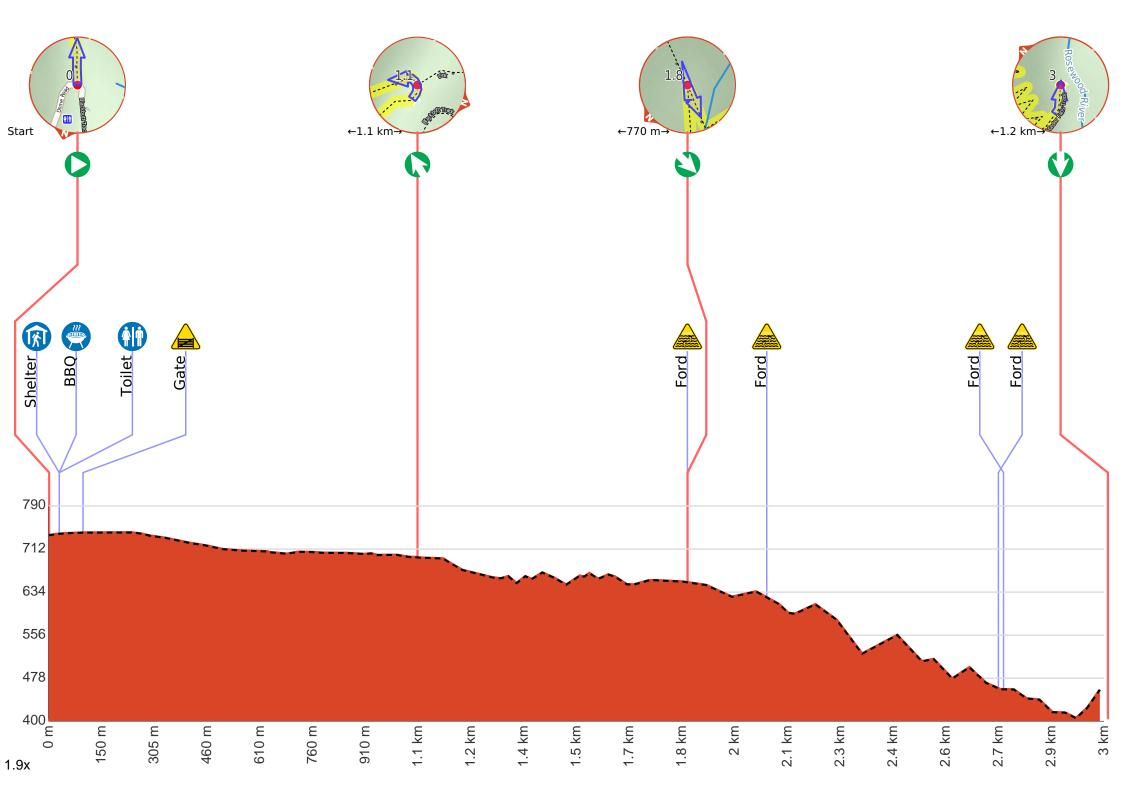
Before you start any journey ensure you;

- Tell someone you trust where you are going and what to do if you are late returning
- Have adequate equipment, supplies, skills & knowledge to undertake this journey safely
- Consider weather forecasts, park/track closures & fire dangers
- Can respond to emergencies & call for help at any point
- · Are healthy and fit enough for this journey

If not, change plans and stay safe. It is okay to delay and ask people for help.





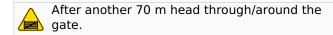




After 30 m pass the shelter (45 m on your left).



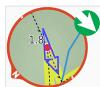
Then pass the toilet (70 m on your left).





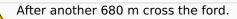
After another 960 m veer left.

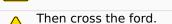


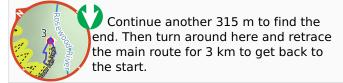


Turn sharp right.











About 50 m past the end is "Red Cedar Falls".