

Protesters Falls Walking Track (Bundjalung Country)

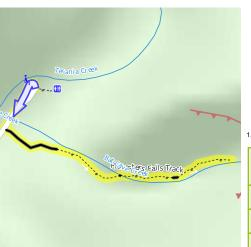








Starting from Terania Creek picnic area at the end of Terania Creek Road you'll walk through a World Heritage rainforest to then come to a spectacular waterfall. Let us begin by acknowledging the Bundjalung people, Traditional Custodians of the land on which we travel today, and pay our respects to their Elders past and present.





Class 3 of 6 Formed track, with some branches and other obstacles	
Quality of track	Formed track, with some branches and other obstacles (3/6)
Gradient	Short steep hills (3/6)
Signage	Clearly signposted (2/6)
Infrastructure	Limited facilities, not all cliffs are fenced (3/6)
Experience Required	Some bushwalking experience recommended (3/6)
Weather	Storms may impact on navigation and safety (3/6)



Getting to the start: From Nimbin Road, 32

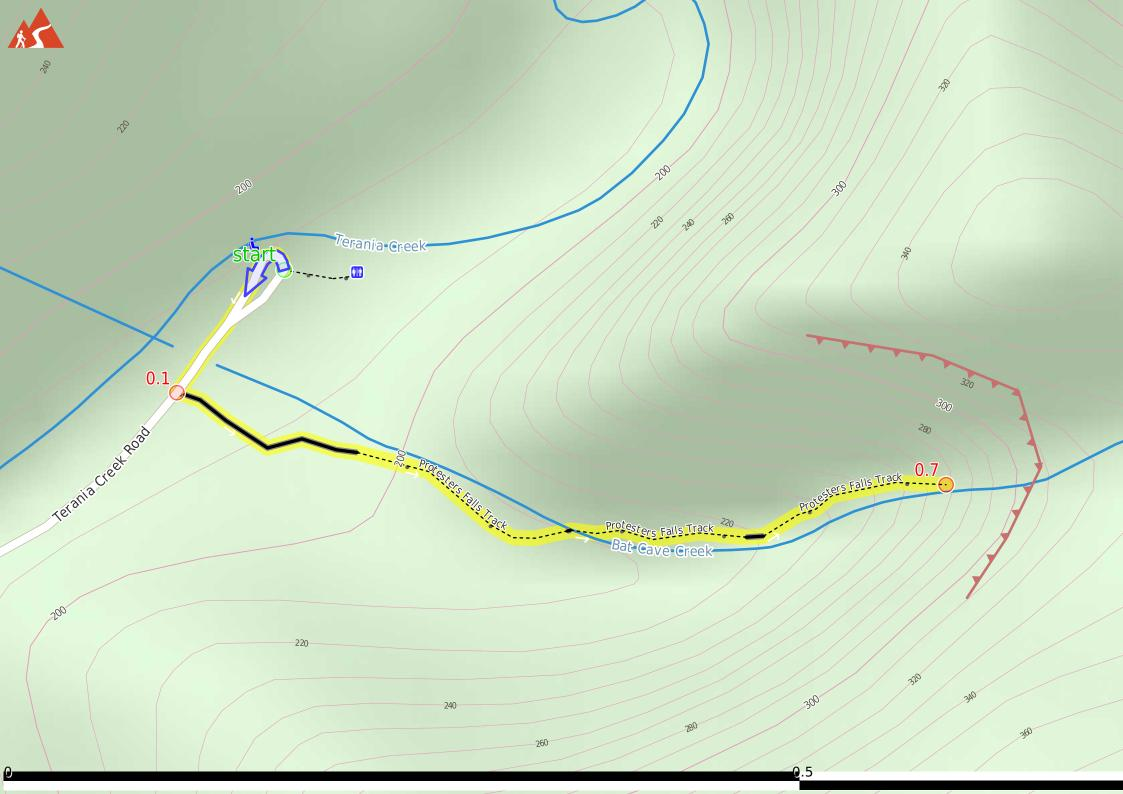
- Turn on to Koonorigan Road, 32 then drive for 4.8 km
- Turn right onto Koonorigan Road, 32 and drive for another 4.9 km
- Turn right onto Tuntable Creek Road, 32 and drive for another 380 m
- Turn left onto Standing Street and drive for another 95 m
- Turn left onto Mill Street and drive for another 14.9 km
- Keep left onto Terania Creek Road and drive for another 50 m

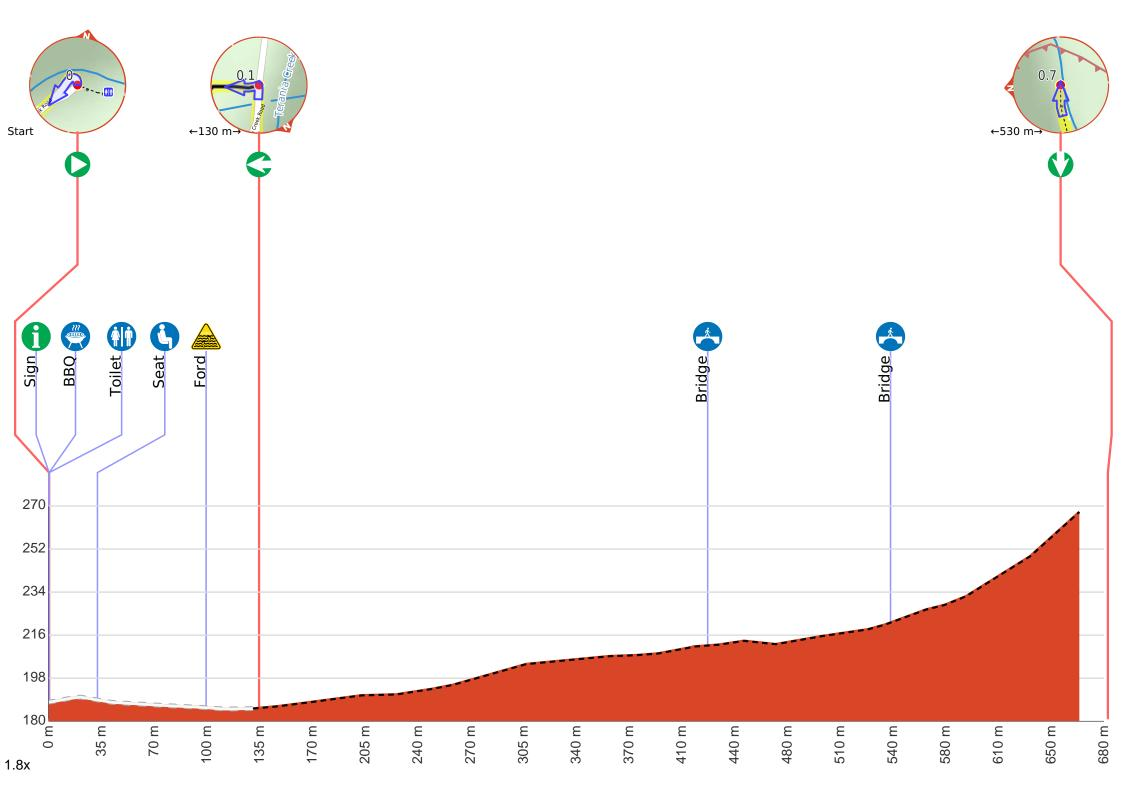
Before you start any journey ensure you;

- Tell someone you trust where you are going and what to do if you are late returning
- Have adequate equipment, supplies, skills & knowledge to undertake this journey safely
- · Consider weather forecasts, park/track closures & fire dangers
- Can respond to emergencies & call for help at any point
- · Are healthy and fit enough for this journey

If not, change plans and stay safe. It is okay to delay and ask people for help.









Fir

Find the sign at the start.



Find the BBQ at the start.



Find the toilet at the start.



After 30 m pass a seat (10 m on your right).



After another 45 m continue straight.



After another 25 m cross the ford (about 15 m long)



After another 20 m turn left.



After another 280 m cross the bridge (about 2 m long)



After another 110 m cross the bridge (about 10 m long)



After another 125 m come to "Protestors Falls".



About 60 m past the end is "Protestors Falls".



Turn around here and retrace the main route for 660 m to get back to the start.