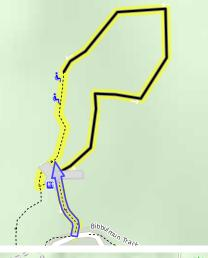
## Valley of the Giants Tree Top Walk

10 min to 20 min

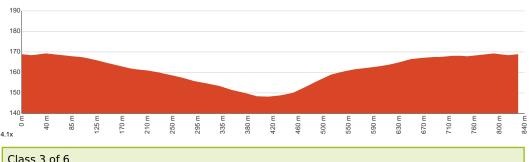




Starting from the Treetop Walk Car Park, Tingledale, this circuit walk takes you to Valley of the Giants Tree Top Walk. You can enjoy the exhilarating bird's eye view of the giant eucalypts that are only found in Australia and this region. These giants can grow up to 40 metres and will accompany you as you walk through the metallic suspension bridge. The walk also offers you scenic views of the distant mountains in the region in certain sections as well. There are useful facilities and a lot of shade, and it is open all year round except for Christmas and during extreme weather conditions like lightning and storms. Let us begin by acknowledging the Traditional Custodians of the land on which we travel today, and pay our respects to their Elders past and present.







Formed track, with some branches and other obstacles

Quality of track	Clear and well formed track or trail (2/6)
Gradient	Gentle hills with occasional steps (2/6)
Signage	Clearly signposted (2/6)
Infrastructure	Generally useful facilities (such as fenced cliffs and seats) (2/6)
Experience Required	No experience required (1/6)
Weather	Storms may impact on navigation and safety (3/6)

**Getting to the start**: From South Coast Highway, 1, Tingledale.

- Turn on to Anderson Road then drive for 680 m
- Turn sharp right onto Valley of the Giants Road and drive for another 3.3 km
- Continue onto Big Tree Road and drive for another 950 m

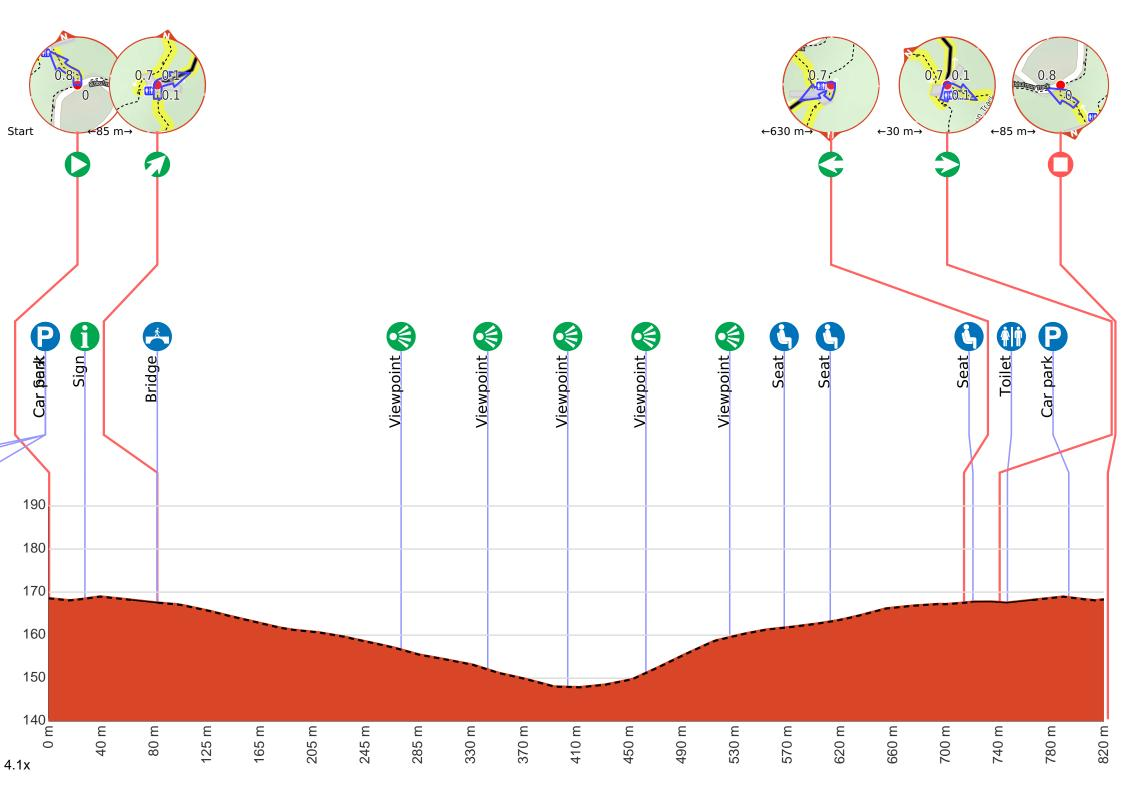
## Before you start any journey ensure you;

- Tell someone you trust where you are going and what to do if you are late returning
- · Have adequate equipment, supplies, skills & knowledge to undertake this journey safely
- Consider weather forecasts, park/track closures & fire dangers
- Can respond to emergencies & call for help at any point
- Are healthy and fit enough for this journey
- If not, change plans and stay safe. It is okay to delay and ask people for help.



Bushwalking is fun but also can be dangerous. All information here is general and your personal and specific situation needs to be considered. You need to be prepared to cope with all kinds of errors and/or omissions. Neither the authors nor publishers accept responsibility or liability for any inconvenience, loss or injury sustained. © bushwalk.com. The maps and some text in this document are generated using Open Database Licenced data © OpenStreetMap contributors and other sources.







Treetop Walk Carpark (about 145 m back from the start).

There is a seat (about 115 m back from the Ľ start).

Treetop Walk Carpark (about 55 m back from P the start).

Find the Welcome to the valley of the giants: Tree Top Walk at the start.

After another 55 m **veer right**, to head along Valley of the Giants Tree Top Walk.

Ρ

Then cross the bridge (about 470 m long)

Then come to the viewpoint. 

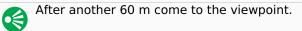




After another 70 m come to the viewpoint.



After another 65 m come to the viewpoint.





G

After another 65 m come to the viewpoint.



After another 45 m pass a seat (9 m on your

After another 35 m pass a seat (8 m on your G right).

After another 110 m pass a seat (125 m on your right).

	Turn left.
	After another 35 m pass the toilet (5 m on your right).
P	After another 50 m pass the "Treetop Walk Carpark" (80 m on your right).

About 185 m past the end is "Treetop Walk Ρ Carpark".



