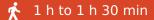


## Bundabulla Lookout Walk (Kamilaroi Country)



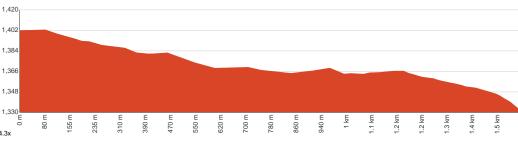






A return walk to Bundabulla Lookout in Mount Kaputar National Park for great views over the area. Let us begin by acknowledging the Kamilaroi people, Traditional Custodians of the land on which we travel today, and pay our respects to their Elders past and present.





Class 3 of 6 Formed track, with some branches and other obstacles	
Quality of track	Clear and well formed track or trail (2/6)
Gradient	Short steep hills (3/6)
Signage	Directional signs along the way (3/6)
Infrastructure	Limited facilities, not all cliffs are fenced (3/6)
Experience Required	No experience required (2/6)
Weather	Storms may impact on navigation and safety (3/6)
Cathing to the group, From Danger Street A20	



Getting to the start: From Dangar Street, A39

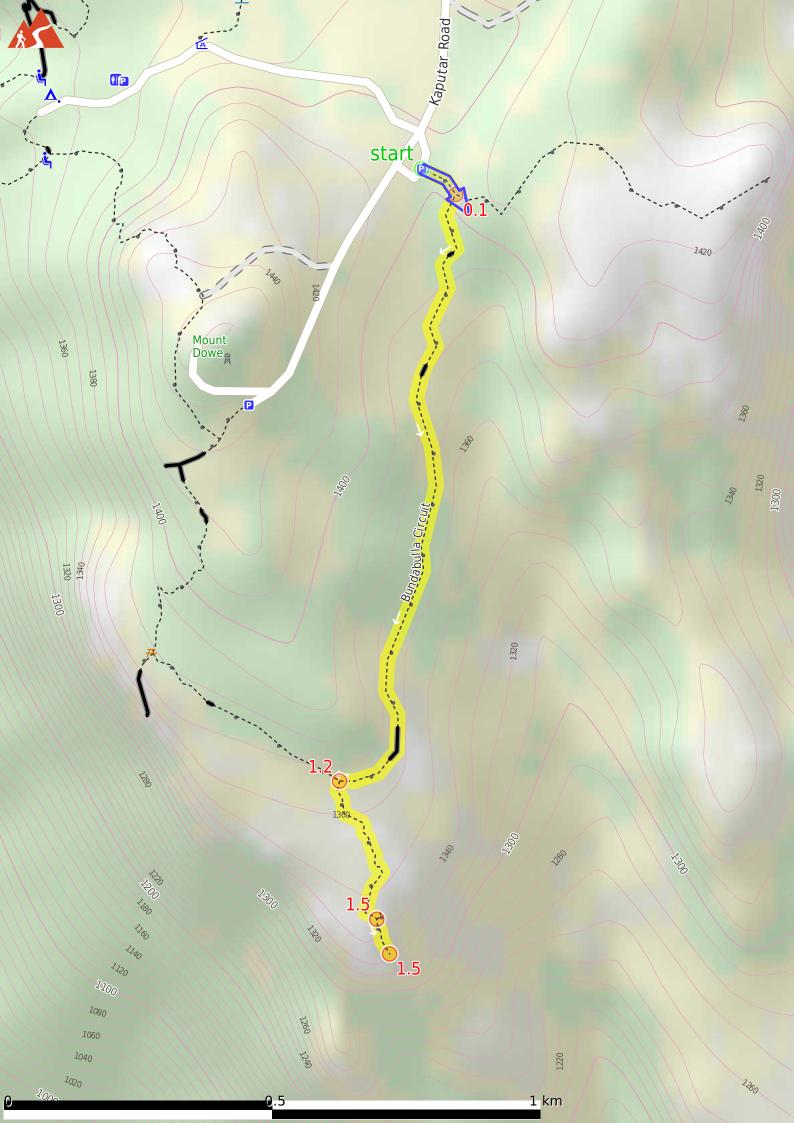
- Turn on to Tibbereena Street then drive for 820 m
- Turn right onto Maitland Street and drive for another 2.9 km
- Turn left onto Kaputar Road and drive for another 47.3 km
- Turn right onto Kaputar Road and drive for another 480 m
- Keep left and drive for another 65 m

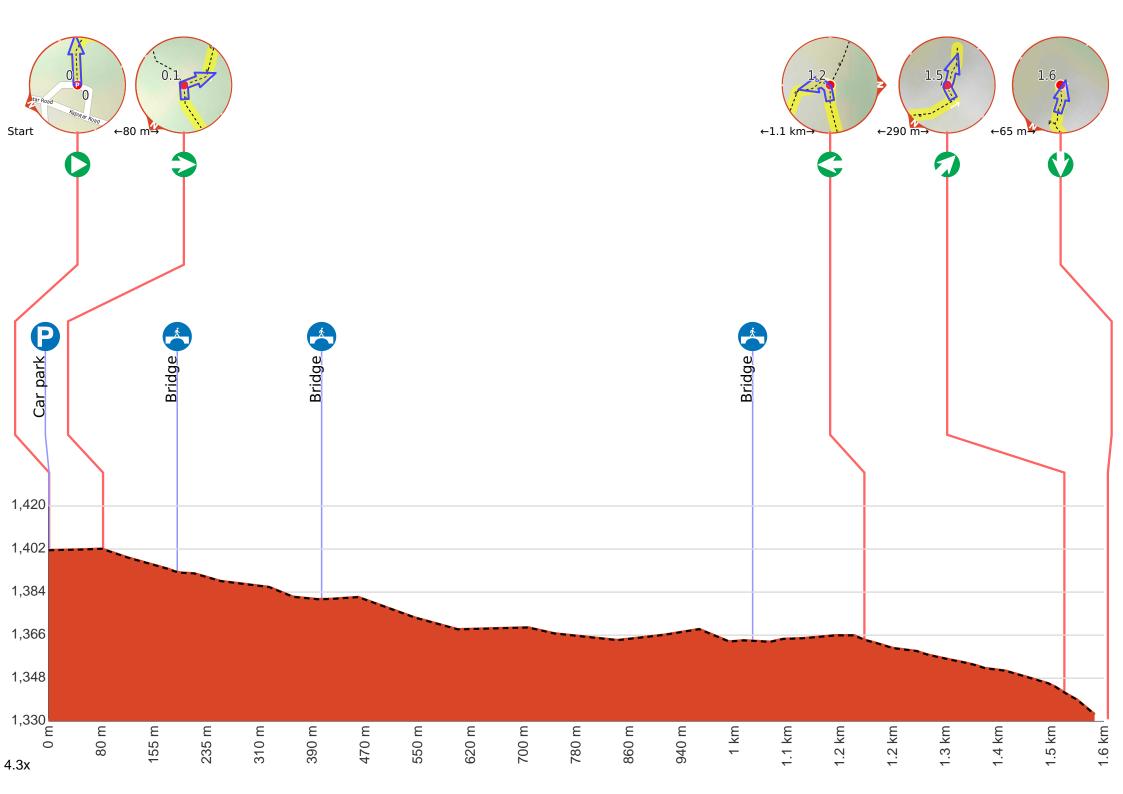
## Before you start any journey ensure you;

- Tell someone you trust where you are going and what to do if you are late returning
- · Have adequate equipment, supplies, skills & knowledge to undertake this journey safely
- Consider weather forecasts, park/track closures & fire dangers
- Can respond to emergencies & call for help at any point
- Are healthy and fit enough for this journey

If not, change plans and stay safe. It is okay to delay and ask people for help.







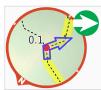
**Getting started:** From the car park off Kaputar Road (just southeast of intersection with Dawson Springs Road), head directly away from Kaputar Road along Lindsay Rock Tops Walk Track. 75 metres in, make a perpendicular right turn and head along Bundabulla Circuit Track to continue along Bundabulla Lookout Walk Track.



Lindesay Car Park **Start** (a walking track).



Find the Lindesay Car Park at the start.



After another 80 m turn right.



After another 110 m cross the bridge (about 8 m long)



After another 200 m cross the bridge (about 20 m long)



After another 610 m cross the bridge (about 60 m long)



After another 105 m turn left.



After another 290 m veer right.



After another 65 m come to "Bundabulla Lookout".



Turn around here and retrace the main route for 1.5 km to get back to the start.