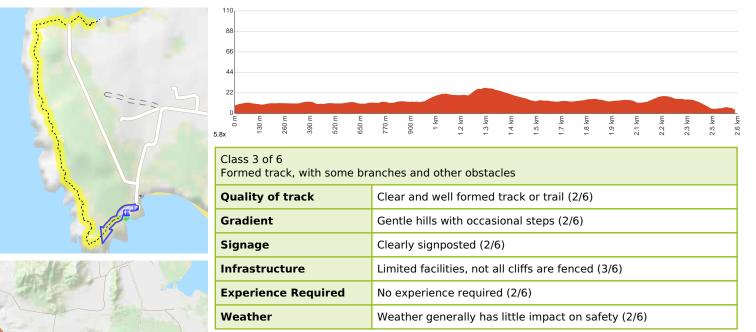


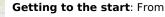
Trousers Point

• 1 h 30 min to 2 h



Starting from the car park at the end of Trousers Point Road, Strzelecki National Park, this return walk leads to Trousers Point via the Trousers Point Walk. Pristine white beaches in gorgeous bays, crystal clear waters and vistas of mountains and uninhabited islands make this the most photographed and celebrated beach on Flinders Island. This walk starts from Trousers Point Beach and follows a coastal track to Trousers Point, offering stunning views over Bass Strait islands. Before heading back, why not take a break once you reach the Fotheringate Beach with fascinating granite caves and limestone formations. You can backtrack your steps or opt for the quicker gravel road. Let us begin by acknowledging the Traditional Custodians of the land on which we travel today, and pay our respects to their Elders past and present.





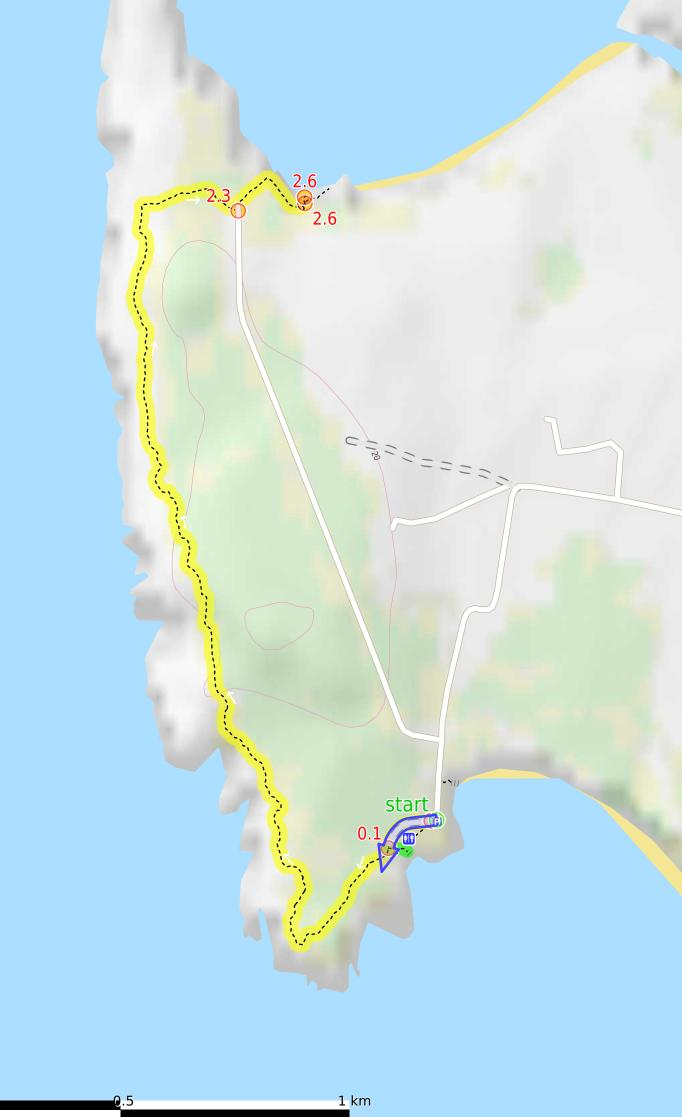
- Turn on to Main Street then drive for 19.7 km
- Turn left onto Trousers Point Road, C806 and drive for another 8.5 km
- Turn right onto Trousers Point Road and drive for another 1.5 km

Before you start any journey ensure you;

- Tell someone you trust where you are going and what to do if you are late returning
- Have adequate equipment, supplies, skills & knowledge to undertake this journey safely
- Consider weather forecasts, park/track closures & fire dangers
- Can respond to emergencies & call for help at any point
- Are healthy and fit enough for this journey
- If not, change plans and stay safe. It is okay to delay and ask people for help.

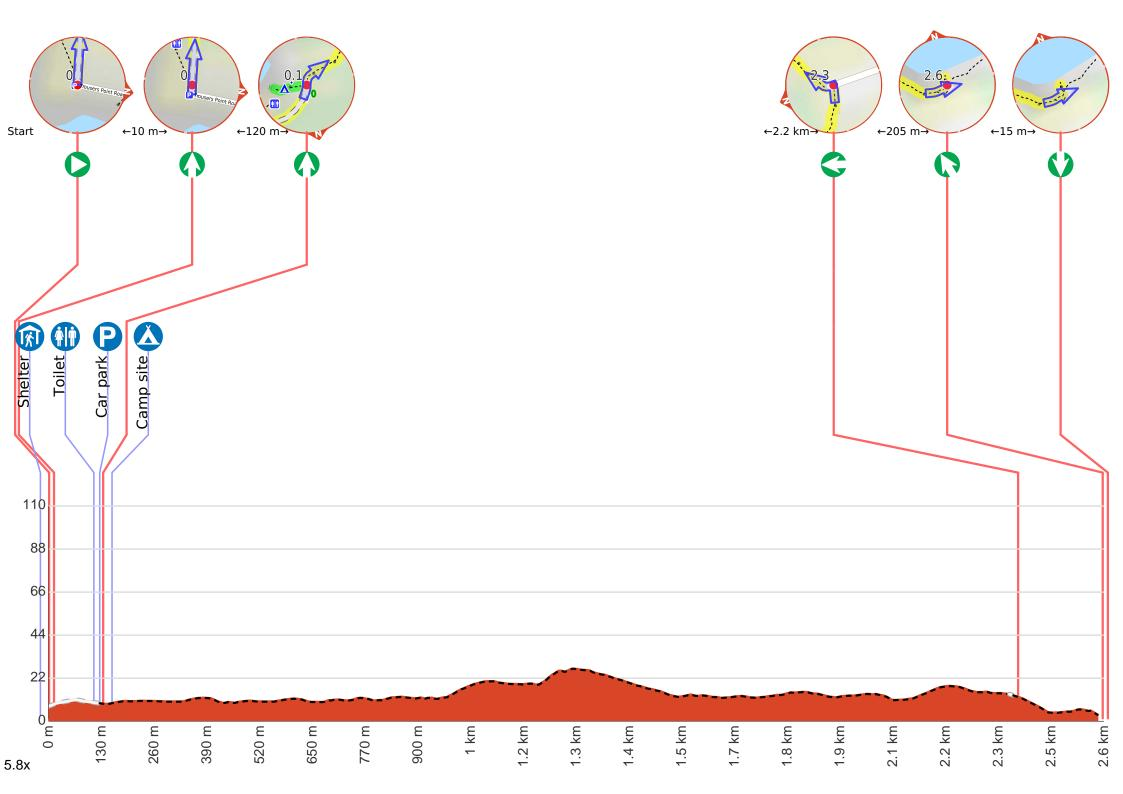






Q.5

0





E

Å

After another 10 m continue straight.

There is a shelter (about 35 m back from the **I**<u>k</u>I start).

After 130 m pass the toilet (35 m on your left).

After another 15 m to find the car park.

Start of an optional side trip: An optional side trip to the beach, go ahead and have a swim if you'd like to.

> To start this optional side trip turn left here. Start.

After another 45 m come to a camp site.

The end.

Turn around and retrace your steps back the 45 m to the main route.

Back at the main route turn left and follow on from the 130 m waypoint.

After another 8 m continue straight, to head along Trousers Point Walk. After another 20 m come to the camp site (25 m

on your left).





the start.

Continue another 15 m to find the end. Then turn around here and retrace the main route for 2.6 km to get back to