Gloucester Falls Walking Track

1 h to 1 h 30 min

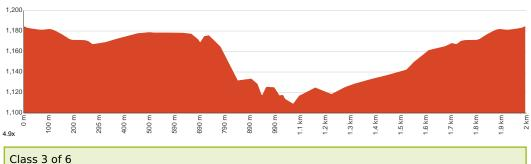






Starting from Gloucester Falls picnic area this circuit walk in Barrington Tops National Park takes you through the forest to lookouts over river and falls. Enjoy the lovely walk than return to the picnic area for a picnic. Let us begin by acknowledging the Biripi & Worimi people, Traditional Custodians of the land on which we travel today, and pay our respects to their Elders past and present.





Formed track, with some branches and other obstacles

Quality of track	Formed track, with some branches and other obstacles (3/6)
Gradient	Short steep hills (3/6)
Signage	Clearly signposted (2/6)
Infrastructure	Limited facilities, not all cliffs are fenced (3/6)
Experience Required	Some bushwalking experience recommended (3/6)
Weather	Storms may impact on navigation and safety (3/6)

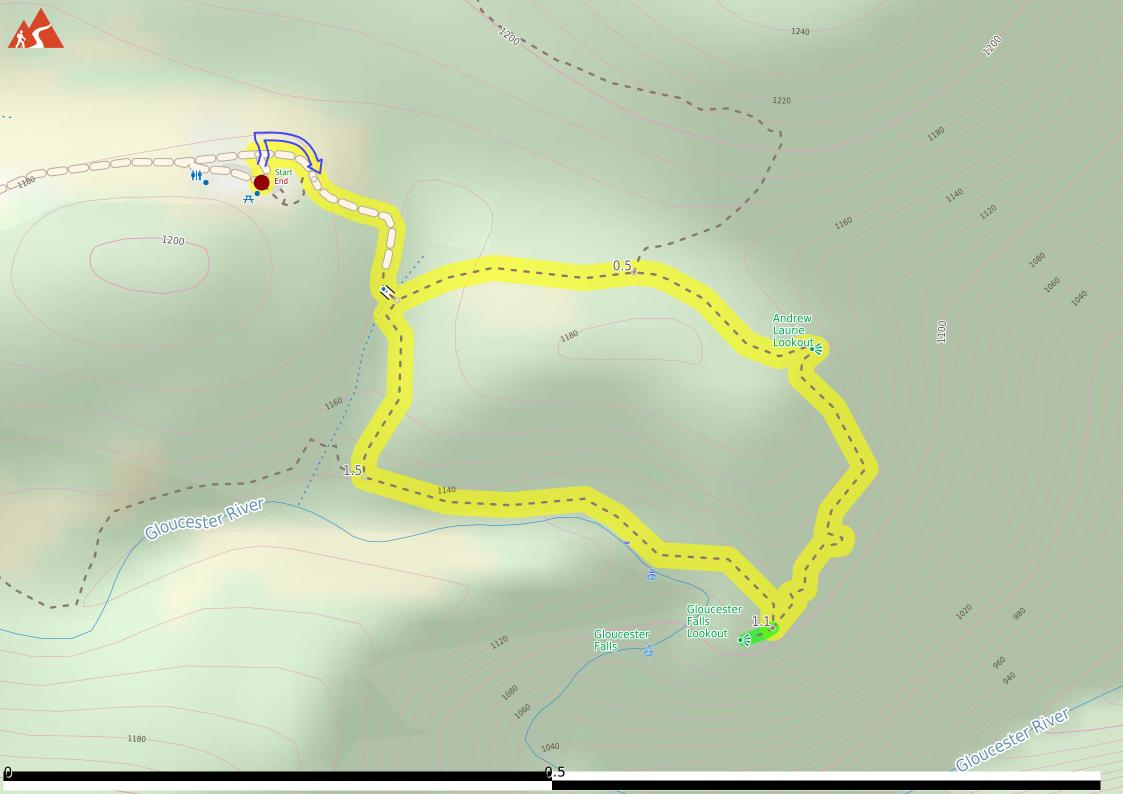
Getting to the start: From The Bucketts Way, 2

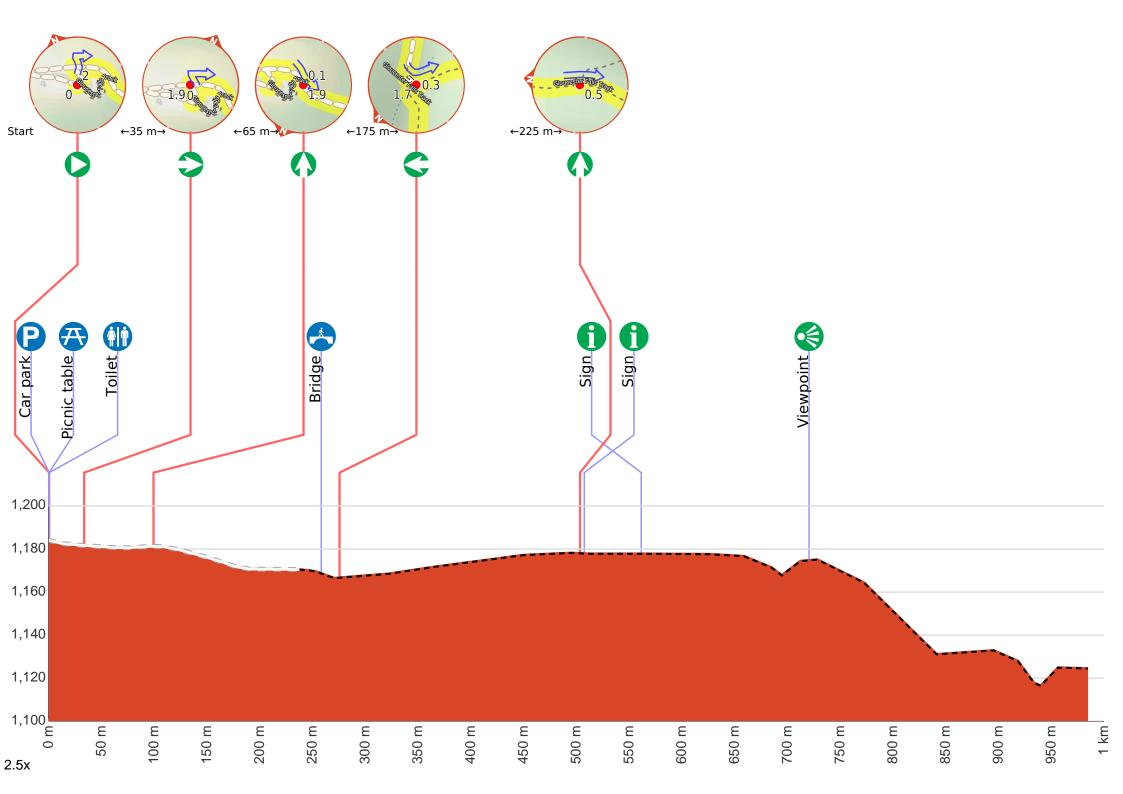
- Turn on to Gloucester Tops Road then drive for 6.2 km
- Turn left onto Gloucester Tops Road and drive for another 15.4 km
- Turn sharp left onto Gloucester Tops Road and drive for another 9.6 km
- Continue onto Gloucester Tops Road and drive for another 7.9 km
- Keep left onto Gloucester Tops Road and drive for another 5.4 km
- Keep left onto Gloucester Tops Road and drive for another 3.8 km
- Turn left and drive for another 440 m
- Keep right and drive for another 80 m

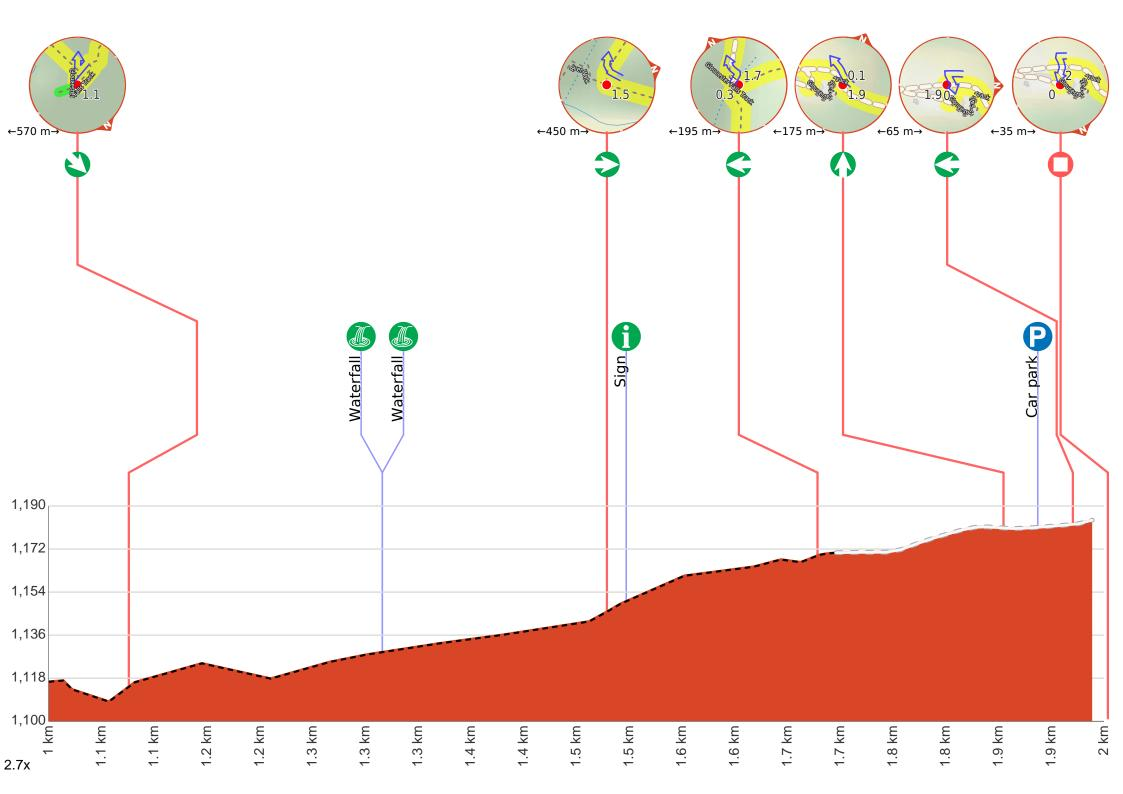
Before you start any journey ensure you;

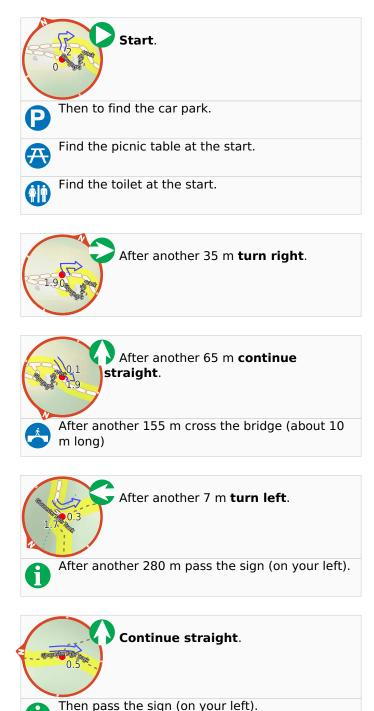
- Tell someone you trust where you are going and what to do if you are late returning
- Have adequate equipment, supplies, skills & knowledge to undertake this journey safely
- Consider weather forecasts, park/track closures & fire dangers
- Can respond to emergencies & call for help at any point
- Are healthy and fit enough for this journey
- If not, change plans and stay safe. It is okay to delay and ask people for help.











After another 210 m come to the "Andrew Laurie Lookout".

After another 400 m come to the "Gloucester Falls Lookout" (35 m on your right).

Start of an optional side trip: Side trip to Gloucester Falls lookout with views over falls.

To start this optional side trip continue straight here. **Start**.

After another 30 m come to "Gloucester Falls Lookout".

About 105 m past the end is "Gloucester Falls".



Continue another 0 m to find Gloucester Falls Lookout at the end.

Turn around and retrace your steps back the 30 m to the main route.

Back at the main route veer right and follow on from the 1.1 km waypoint.



Turn sharp right.

After another 235 m pass the waterfall (25 m on your left).

Then pass the "Gloucester Falls" (115 m on your left).





After another 20 m pass the sign (on your left).



After another 180 m turn left.



After another 175 m continue straight.



After another 30 m pass the car park (30 m on your left).



After another 35 m **turn left**.



After another 35 m come to the end.