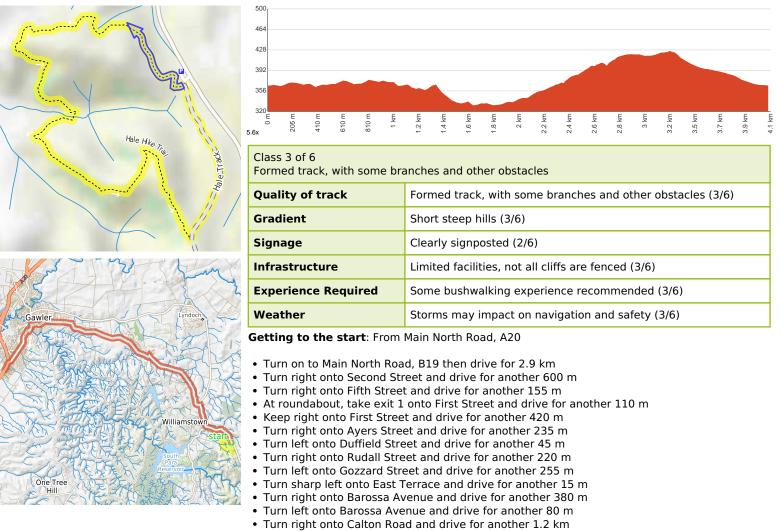


Hale Conservation Park Circuit

1 h 15 min to 2 h



Starting from the car park on Warren Road, Williamstown, this walk takes you on a circuit within Hale Conservation Park via the Hale Hike Trail. This circuit walk explores the rocky lookouts, waterfall and old mine diggings within the park. There are wonderful views of Adelaide farms, bushland and pine trees along the way, and if you're lucky, you may spot an echidna. The lookout provides a great place to catch your breath and contemplate your surroundings, with panoramic views towards the South Para Reservoir and Mount Lofty. The track is well defined and marked with yellow markers. Some parts of the trail are quite narrow, with fairly steep inclines and moderately challenging rocky sections. Let us begin by acknowledging the Traditional Custodians of the land on which we travel today, and pay our respects to their Elders past and present.

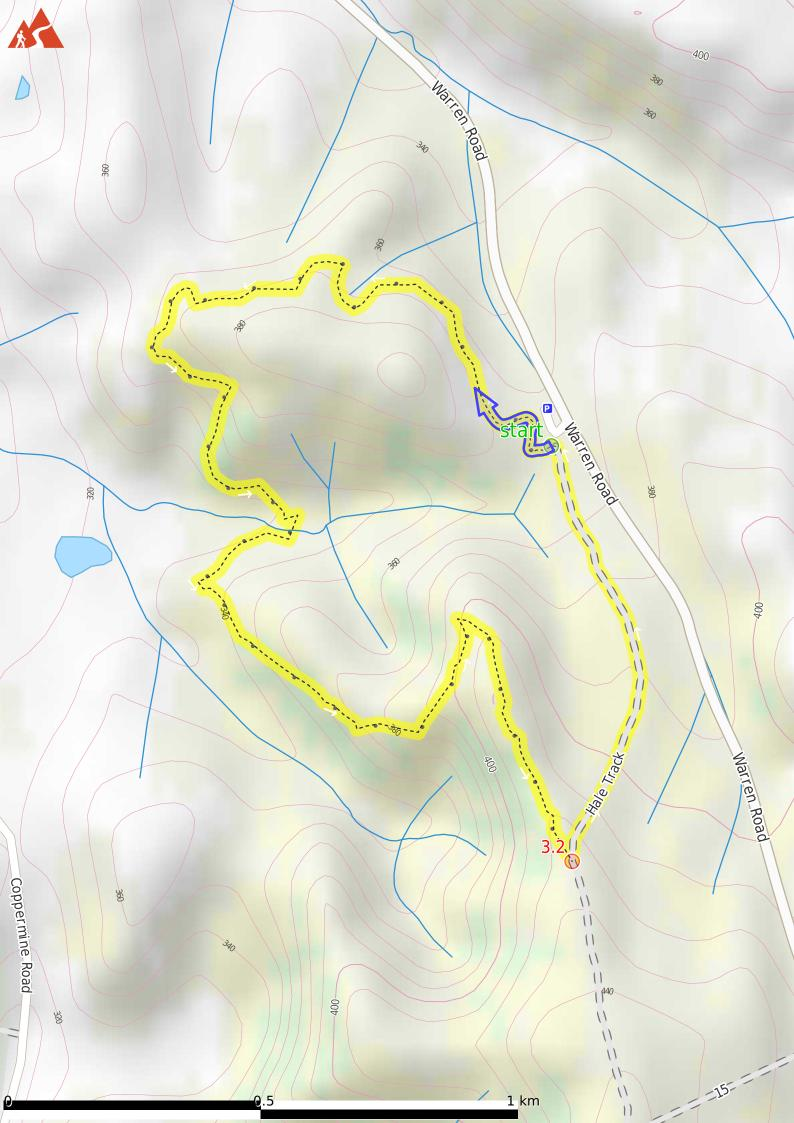


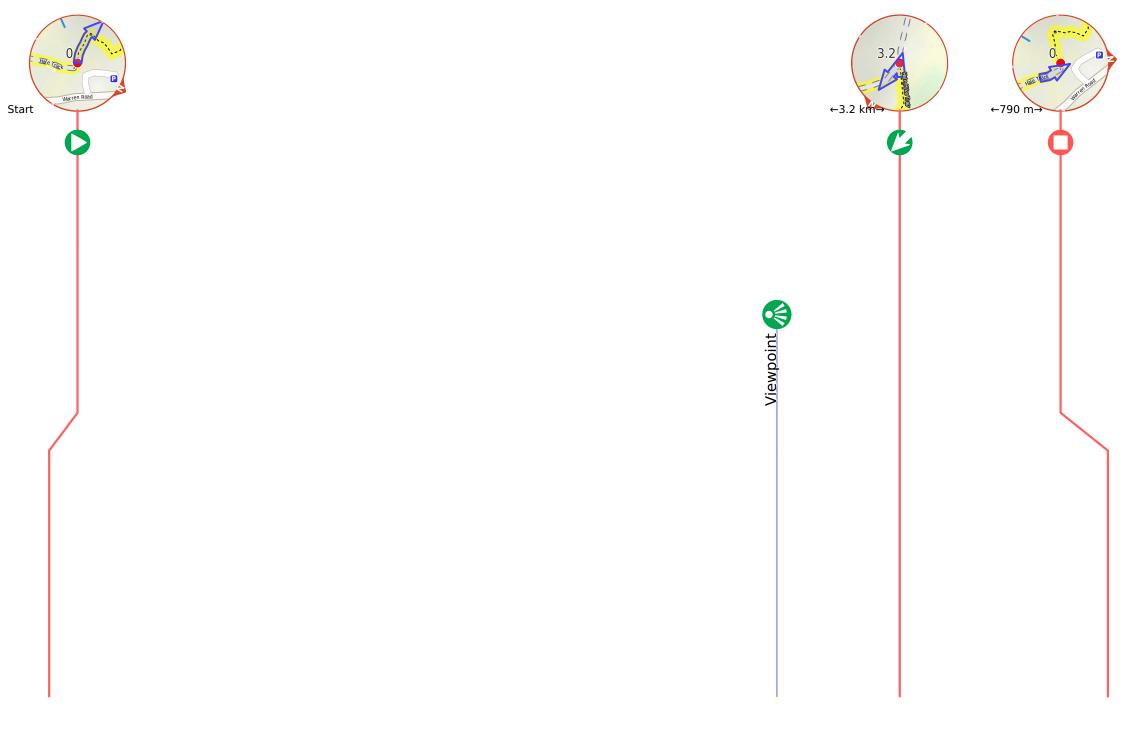
- At roundabout, take exit 1 onto Calton Road and drive for another 840 m
- Turn right onto Balmoral Road and drive for another 6.7 km
- Turn sharp right onto Williamstown Road and drive for another 5.8 km
- Turn right onto Lyndoch Valley Road, B31 and drive for another 4.2 km
- Turn right and drive for another 30 m

Before you start any journey ensure you;

- Tell someone you trust where you are going and what to do if you are late returning
- \bullet Have adequate equipment, supplies, skills & knowledge to undertake this journey safely
- Consider weather forecasts, park/track closures & fire dangers
- Can respond to emergencies & call for help at any point
- Are healthy and fit enough for this journey
- If not, change plans and stay safe. It is okay to delay and ask people for help.

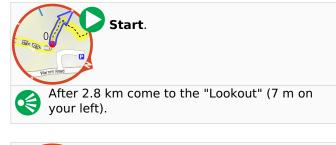






Shape must have at least 2 pairs of points

Getting started: Starting from the car park off Warren Road(2.25km southeast of intersection with Mount Crawford Road), head towards the metal/wooden gate. Pass through the gap on the red part of the gate, and turn right to follow the narrow dirt track that has a green metal structure containing brochures.





After another 470 m (at the intersection of Hale Track & Hale Hike Trail) **turn sharp left**, to head along Hale Track (a vehicle track).



After another 790 m come to the end.