

The Leap Track



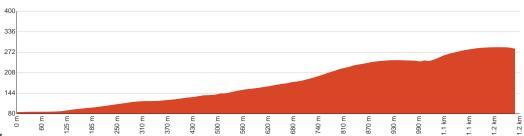






Starting from the end of Westlake Drive, The Leap, this return walk takes you to The Leap Lookout via a track along the creek bed, exploring the dense woodland of Pioneer Peaks National Park along the way. Involves rock scrambling/hopping. As you go through the forest and traverse the steep dirt tracks and boulders, you may question your decision to do this hike. But as soon as you get to the top and be rewarded by the extraordinary views over the land, that doubt will leave its place to admiration. Along with the views, you'll be met by eye-catching rock formations and daunting cliffs as well. Savor the views and enjoy the peaceful ambiance as you catch your breath. On your way back, you can motivate yourself by imagining the ice-cold beer provided at the pub nearby. This track requires a decent level of fitness and sturdy shoes. Also, bring layers of clothing to protect yourself from the windy and cooler weather conditions at the top. Keep an eye out for snakes and ticks. Avoid the track in wet conditions as it gets slippery and dangerous. Let us begin by acknowledging the Traditional Custodians of the land on which we travel today, and pay our respects to their Elders past and present.





Class 4 of 6 Rough track, where fallen trees and other obstacles are likely	
Quality of track	Formed track, with some branches and other obstacles (3/6)
Gradient	Very steep (4/6)
Signage	Directional signs along the way (3/6)
Infrastructure	Limited facilities (such as cliffs not fenced, significant creeks not bridged) (4/6)
Experience Required	Moderate level of bushwalking experience recommended (4/6)
Weather	Foretasted & unexpected storms and severe weather may impact on navigation and safety (4/6)



Getting to the start: From Bruce Highway, A1

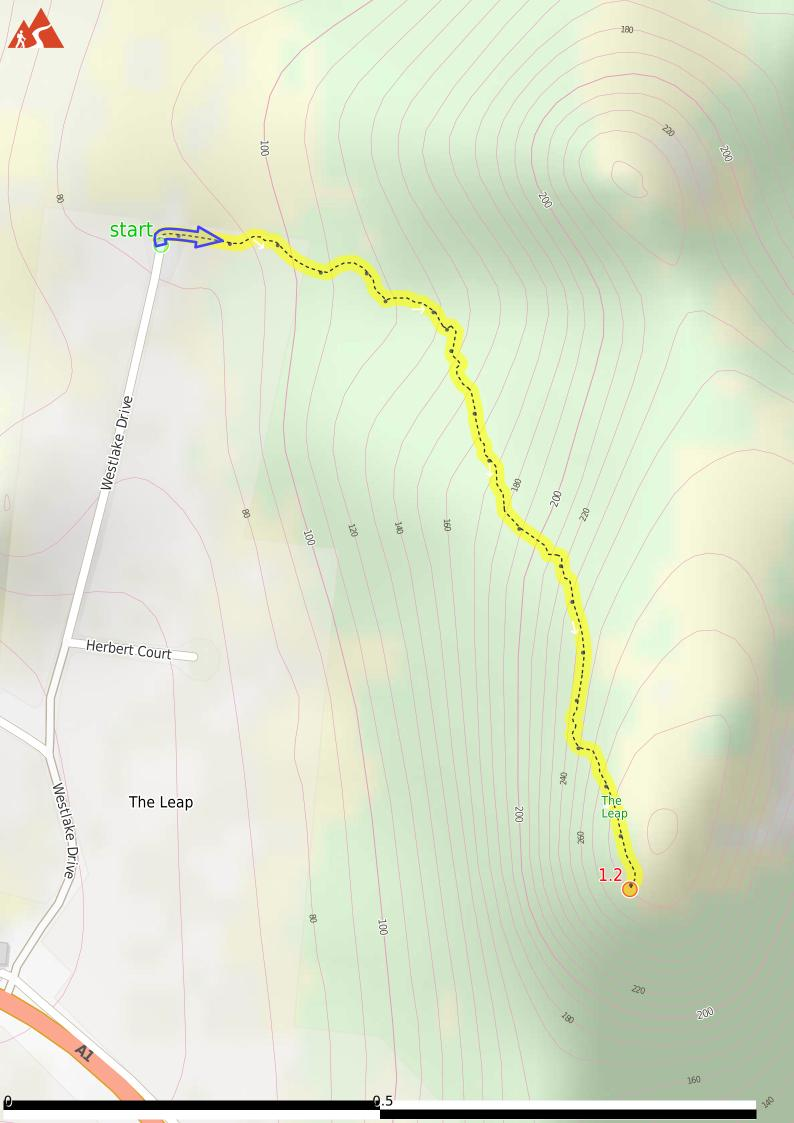
• Turn on to Westlake Drive then drive for 940 m

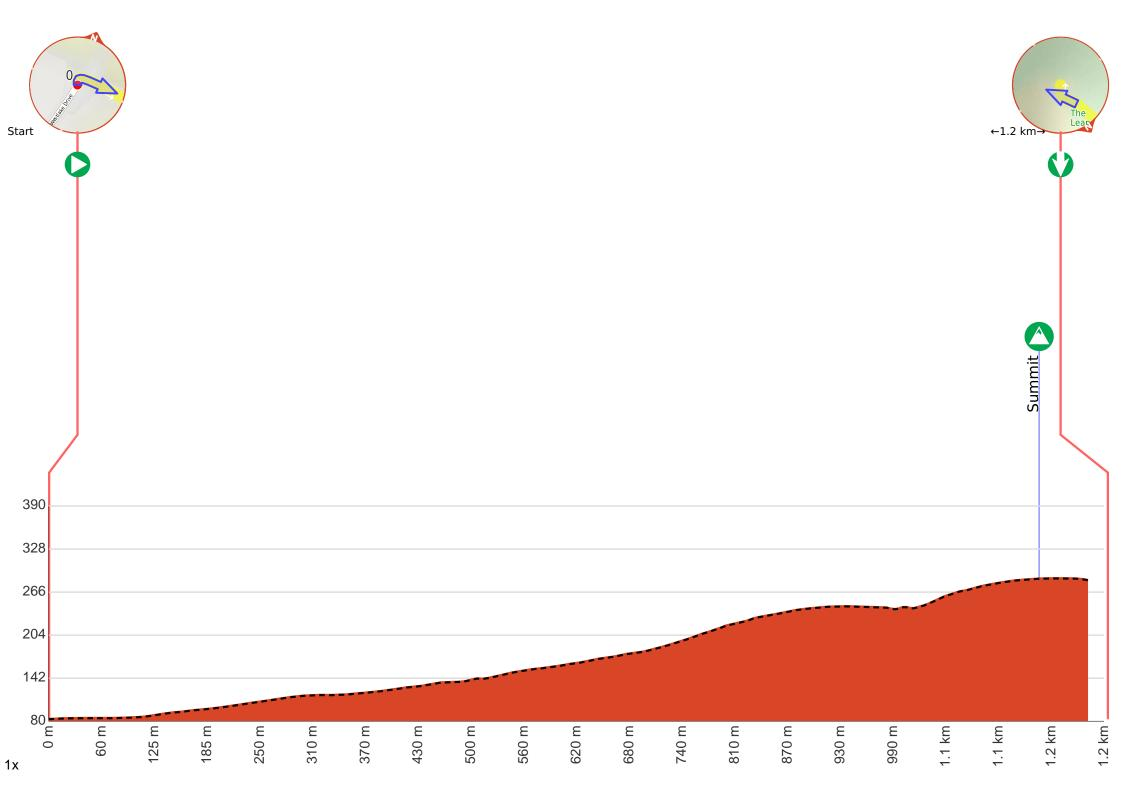
Before you start any journey ensure you;

- Tell someone you trust where you are going and what to do if you are late returning
- Have adequate equipment, supplies, skills & knowledge to undertake this journey safely
- Consider weather forecasts, park/track closures & fire dangers
- Can respond to emergencies & call for help at any point
- Are healthy and fit enough for this journey

If not, change plans and stay safe. It is okay to delay and ask people for help.







Getting started: From the end of Westlake Drive, head along the dirt walking track as it veers right and heads east. Stay on the said track and follow the pink tape to continue along The Leap Track.



Start.



After 1.1 km pass the "The Leap" (15 m on your left).

