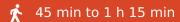


## Forest Walking Track (Biripi & Worimi Country)



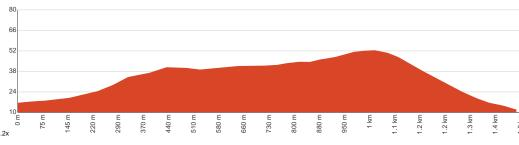






Starting from Indian Head campground this one-way walk leads through rainforest and native grasses to Diamond Head campground, crossing Tadea Creek along the way. If you want to return to the starting point you can retrace your steps or make it a circuit walk by returning along Diamond Head Loop along the coastline. Let us begin by acknowledging the Biripi & Worimi people, Traditional Custodians of the land on which we travel today, and pay our respects to their Elders past and present.





Class 3 of 6 Formed track, with some branches and other obstacles	
Quality of track	Formed track, with some branches and other obstacles (3/6)
Gradient	Short steep hills (3/6)
Signage	Directional signs along the way (3/6)
Infrastructure	Limited facilities, not all cliffs are fenced (3/6)
Experience Required	Some bushwalking experience recommended (3/6)
Weather	Storms may impact on navigation and safety (3/6)



Getting to the start: From Reid Street

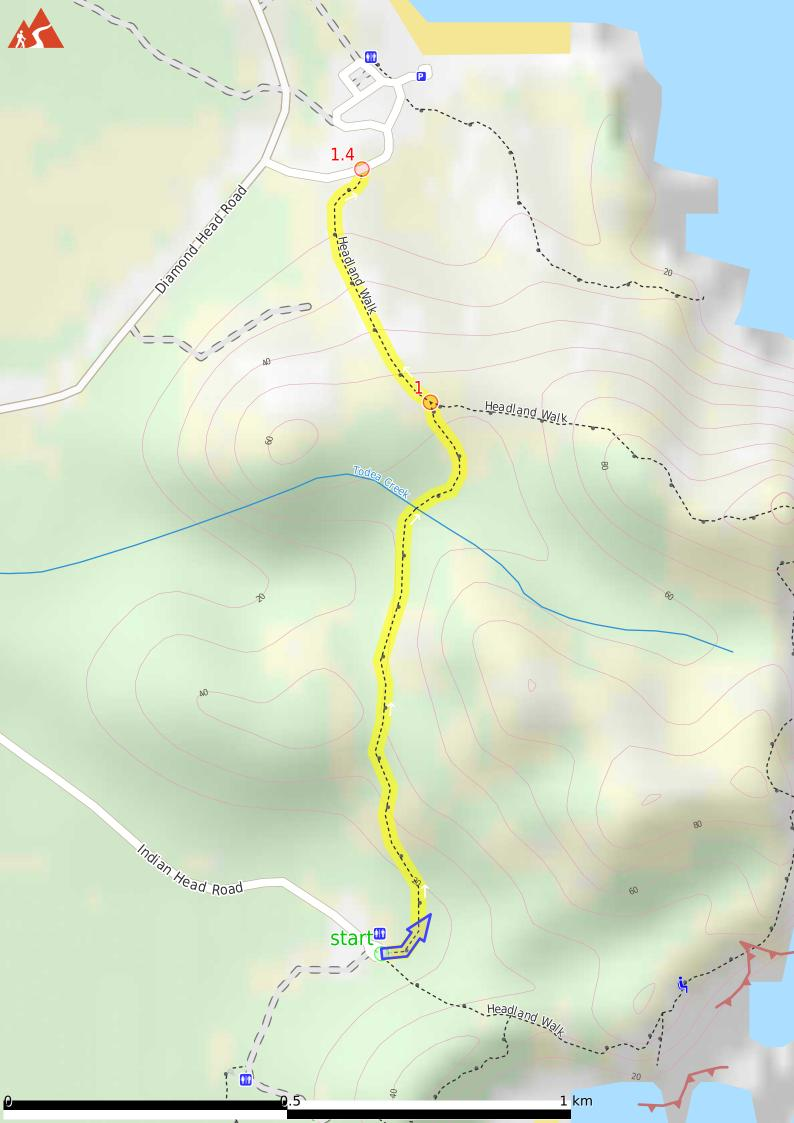
- Turn on to Diamond Head Road then drive for 8.7 km
- Turn left onto Indian Head Road and drive for another 1 km
- Keep left onto Indian Head Road and drive for another 35 m

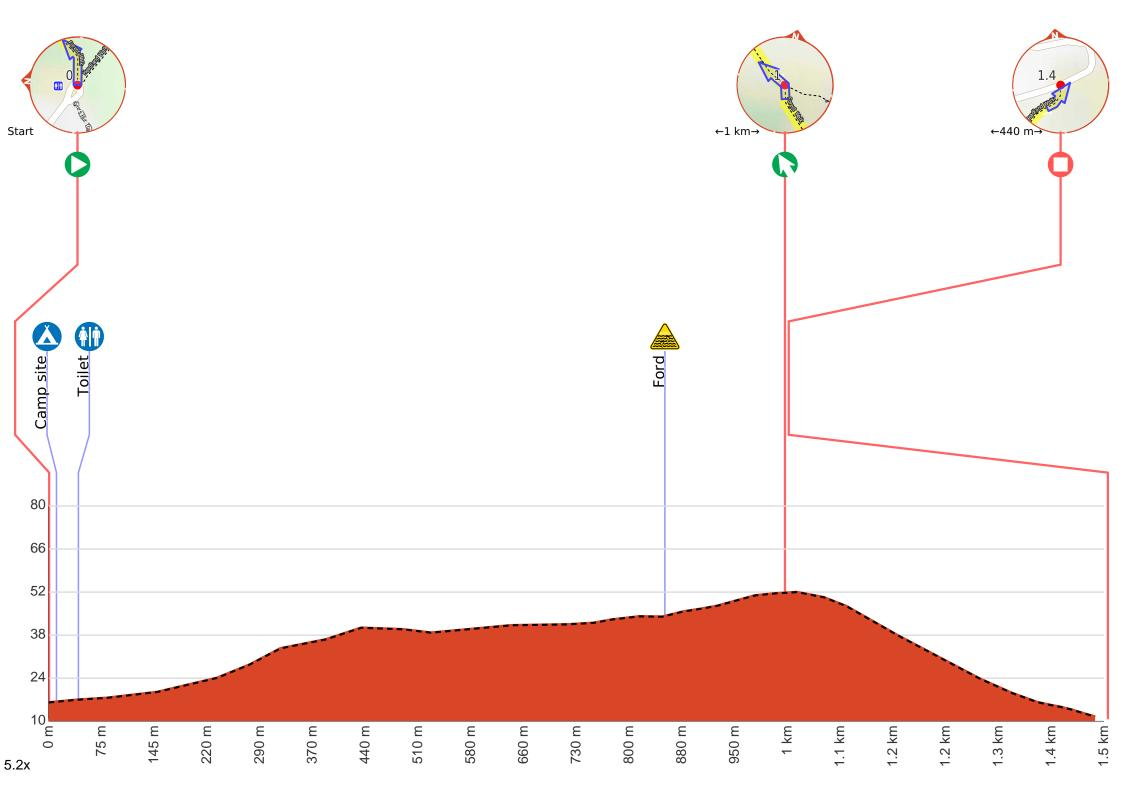
## Before you start any journey ensure you;

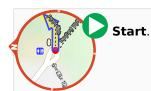
- Tell someone you trust where you are going and what to do if you are late returning
- · Have adequate equipment, supplies, skills & knowledge to undertake this journey safely
- Consider weather forecasts, park/track closures & fire dangers
- Can respond to emergencies & call for help at any point
- Are healthy and fit enough for this journey

If not, change plans and stay safe. It is okay to delay and ask people for help.











Find the Indian Head Camping Area at the start. W:www.nationalparks.nsw.gov.au

There is a fee to use this campsite.



After another 30 m pass the toilet (35 m on your left).



After another 800 m cross the ford.



After another 165 m veer left.



After another 440 m come to the end.



About 185 m past the end is a sign.



About 190 m past the end is a BBQ.