

Red Hill North Mini Circuit



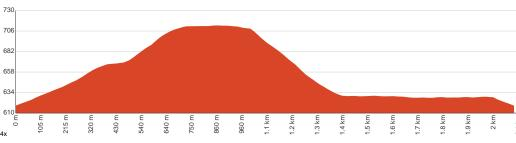


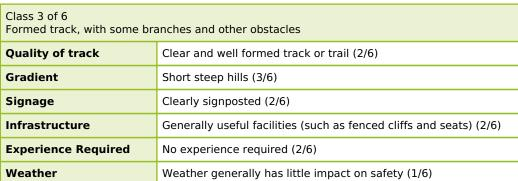




Starting from Buxton Street, Deakin, this circuit walk gives you a mini tour of the northern part of the Red Hill Nature Reserve via various fire trails and loops back. After you enjoy the panoramic views over Canberra from the lookout, you'll pass by "The TARDIS". Try and knock the door, who knows, maybe the infamous doctor is in. Even if he isn't, you still have the option to birdwatch, as there are plenty of bird species in the reserve. The area tends to be busy on the weekends, so try to schedule the walk on a weekday if you want to avoid the crowd. Let us begin by acknowledging the Traditional Custodians of the land on which we travel today, and pay our respects to their Elders past and present.







Horizons
Deakin
Stadium

Deakin
Centre
Centre

Latrobe
Park

Start

Getting to the start: From Adelaide Avenue

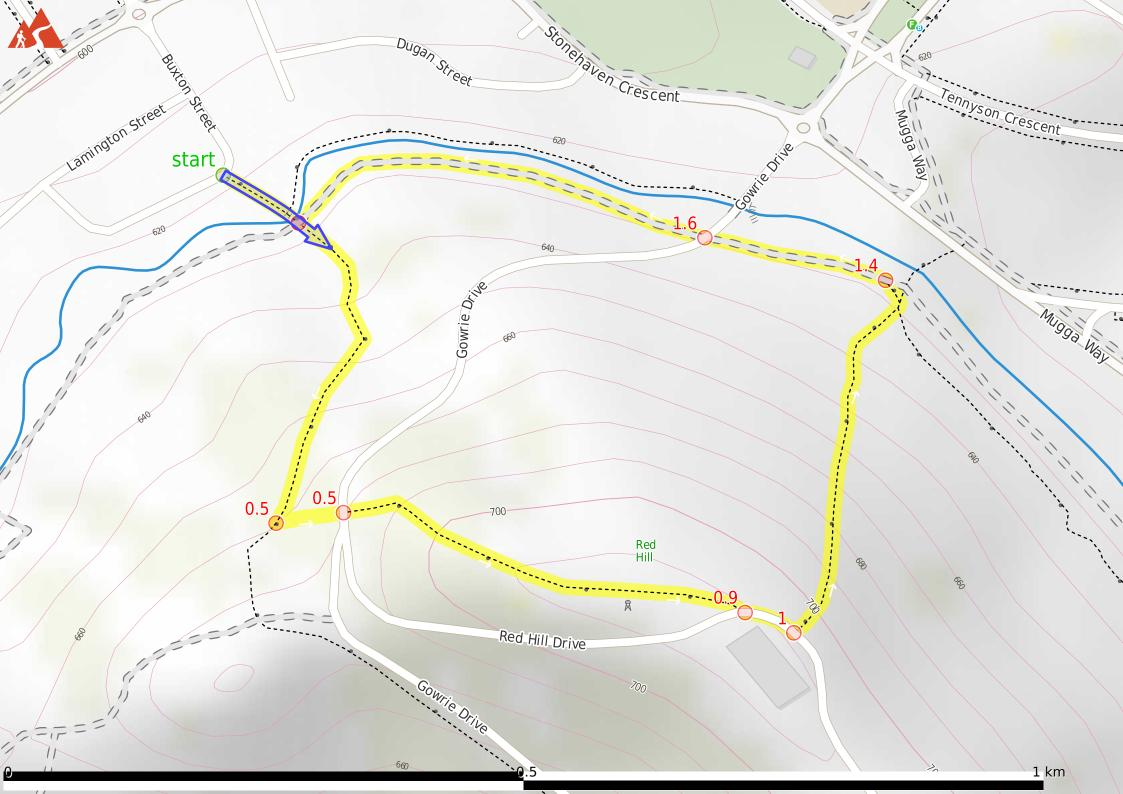
- Turn on to Hopetoun Circuit Offramp then drive for 275 m
- Keep left and drive for another 630 m
- At roundabout, take exit 2 onto Stonehaven Crescent and drive for another 320 m
- At roundabout, take exit 1 onto Buxton Street and drive for another 200 m

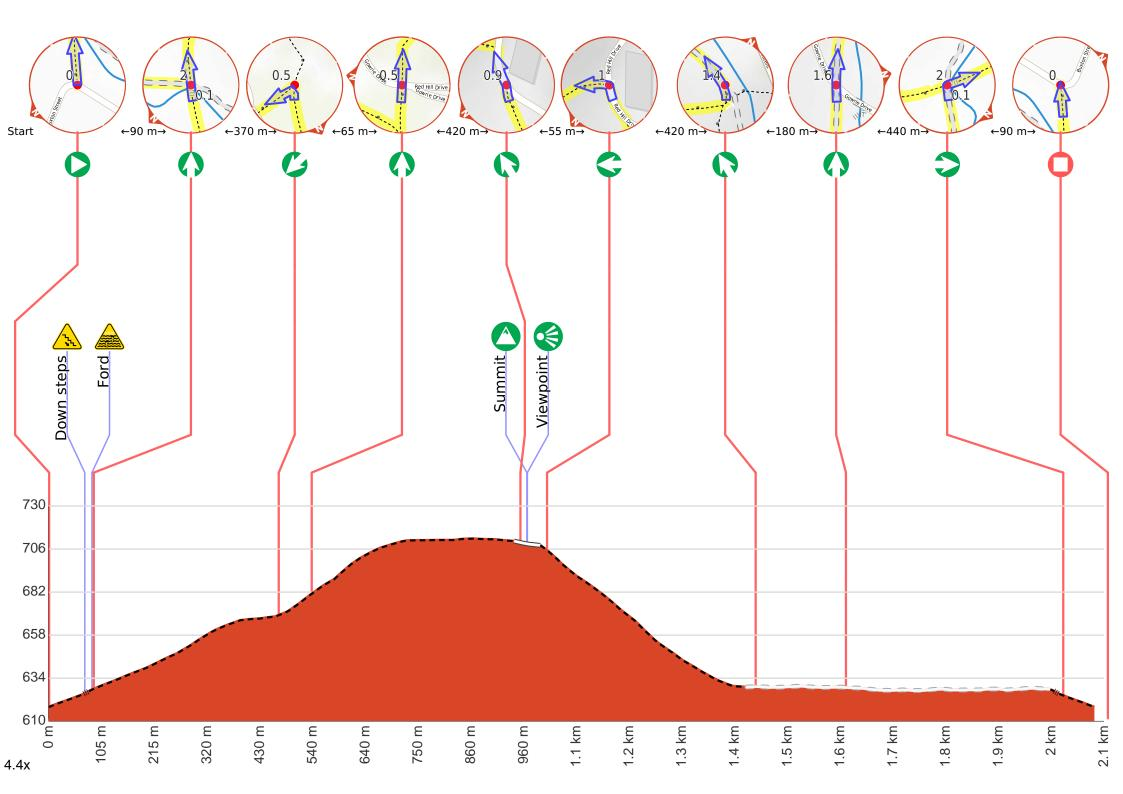
Before you start any journey ensure you;

- Tell someone you trust where you are going and what to do if you are late returning
- · Have adequate equipment, supplies, skills & knowledge to undertake this journey safely
- Consider weather forecasts, park/track closures & fire dangers
- · Can respond to emergencies & call for help at any point
- · Are healthy and fit enough for this journey

If not, change plans and stay safe. It is okay to delay and ask people for help.







Getting started: Starting from Buxton Street(between houses 98 and 101), head towards the metal gate along the dirt path, moving directly away from the road. Pass over/around the gate and follow the semiformed track gently uphill towards the creek crossing. Cross the creek and continue straight along the dirt track into the woodland to continue along Red Hill North Mini Circuit.



Start.



After another 70 m head down the concrete steps (about 10 m long)



Then cross the ford.



After another 4 m continue straight.



After another 370 m turn sharp left.



After another 65 m continue straight.



After another 430 m pass the "Red Hill" (40 m on your left).



Veer left, to head along Red Hill



After another 15 m come to the "Red Hill Lookout" (15 m on your left).



After another 40 m turn left.



After another 420 m veer left.



After another 180 m continue straight.



After another 440 m turn right.



After another 90 m come to the end.